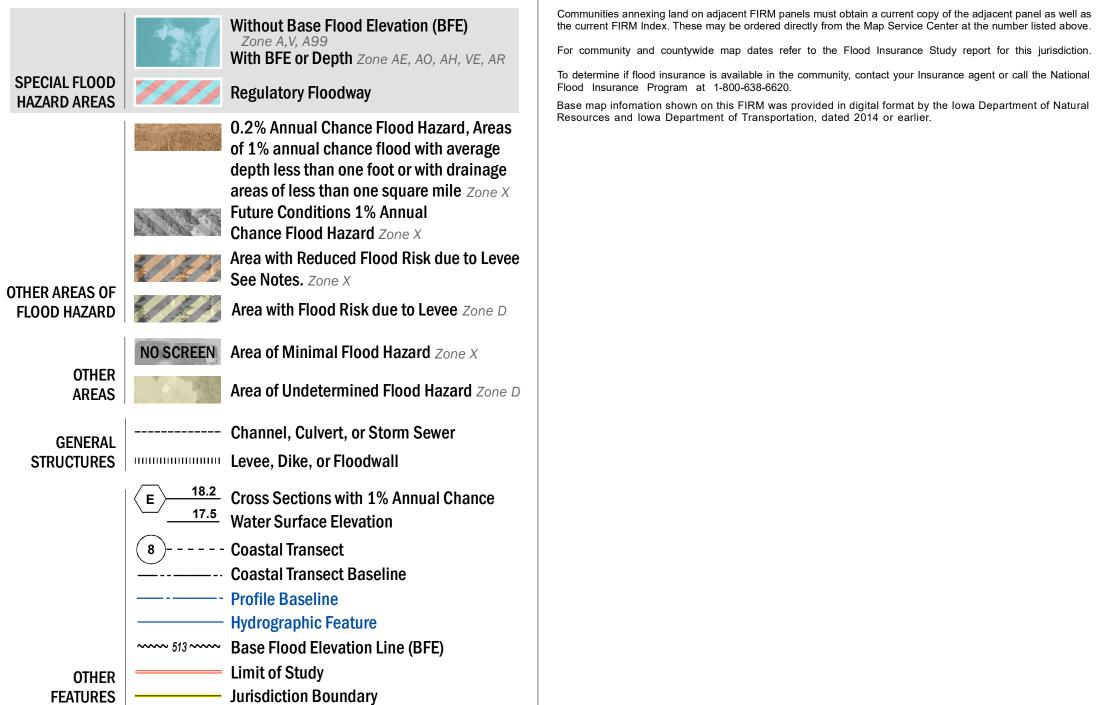


4770^{000m}N

FLOOD HAZARD INFORMATION

SEE FIS REPORT FOR ZONE DESCRIPTIONS AND INDEX MAP THE INFORMATION DEPICTED ON THIS MAP AND SUPPORTING DOCUMENTATION ARE ALSO AVAILABLE IN DIGITAL FORMAT AT HTTPS://MSC.FEMA.GOV



NOTES TO USERS

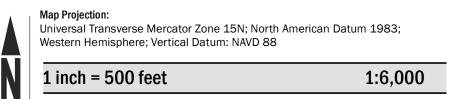
For information and questions about this map, available products associated with this FIRM including historic versions of this FIRM, how to order products or the National Flood Insurance Program in general, please call the FEMA Map Information eXchange at 1-877-FEMA-MAP (1-877-336-2627) or visit the FEMA Map Service Center website at http://msc.fema.gov. Available products may include previously issued Letters of Map Change, a Flood Insurance Study Report, and/or digital versions of this map. Many of these products can be ordered or obtained directly from the website. Users may determine the current map date for each FIRM panel by visiting the FEMA Map Service Center website or by calling the FEMA Map Information eXchange.

For community and countywide map dates refer to the Flood Insurance Study report for this jurisdiction.

To determine if flood insurance is available in the community, contact your Insurance agent or call the National

Base map infomation shown on this FIRM was provided in digital format by the Iowa Department of Natural Resources and Iowa Department of Transportation, dated 2014 or earlier.


SCALE





PANEL LOCATOR







COMMUNITY	NUMBER	PANEL	SUFFIX
SIOUX CENTER, CITY	190658	0442	D
SIOUX COUNTY	190906	0442	D

PRELIMINARY 5/29/2020

VERSION NUMBER 2.4.3.0

MAP NUMBER 19167C0442D

EFFECTIVE DATE