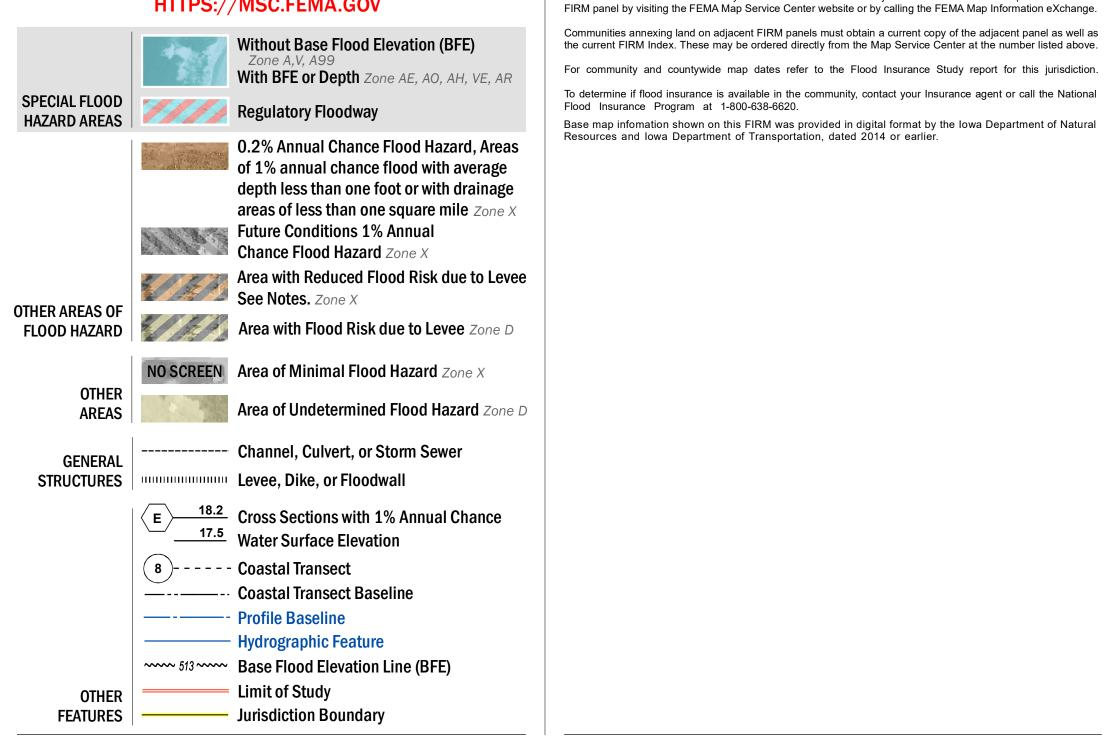


FLOOD HAZARD INFORMATION

SEE FIS REPORT FOR ZONE DESCRIPTIONS AND INDEX MAP THE INFORMATION DEPICTED ON THIS MAP AND SUPPORTING DOCUMENTATION ARE ALSO AVAILABLE IN DIGITAL FORMAT AT HTTPS://MSC.FEMA.GOV



NOTES TO USERS

For information and questions about this map, available products associated with this FIRM including


historic versions of this FIRM, how to order products or the National Flood Insurance Program in general,

please call the FEMA Map Information eXchange at 1-877-FEMA-MAP (1-877-336-2627) or visit the FEMA Map Service Center website at http://msc.fema.gov. Available products may include previously issued Letters

of Map Change, a Flood Insurance Study Report, and/or digital versions of this map. Many of these products

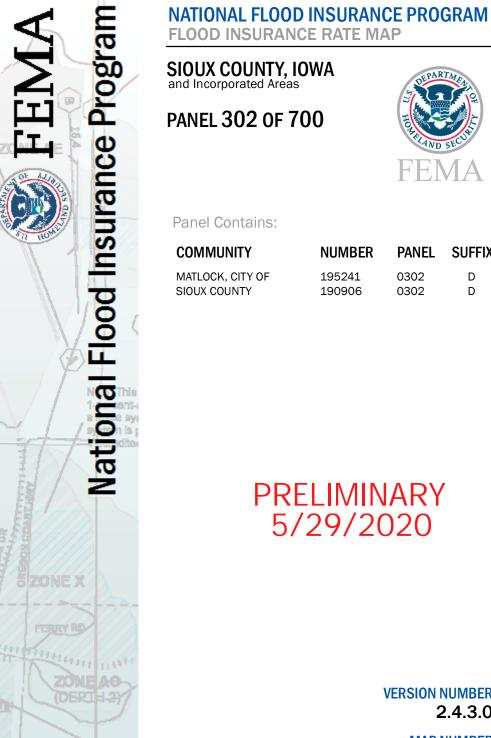
can be ordered or obtained directly from the website. Users may determine the current map date for each

SCALE



PANEL LOCATOR







COMMUNITY	NUMBER	PANEL	SUFFIX
MATLOCK, CITY OF	195241	0302	D
SIOUX COUNTY	190906	0302	D

PRELIMINARY 5/29/2020

VERSION NUMBER 2.4.3.0

MAP NUMBER 19167C0302D

EFFECTIVE DATE