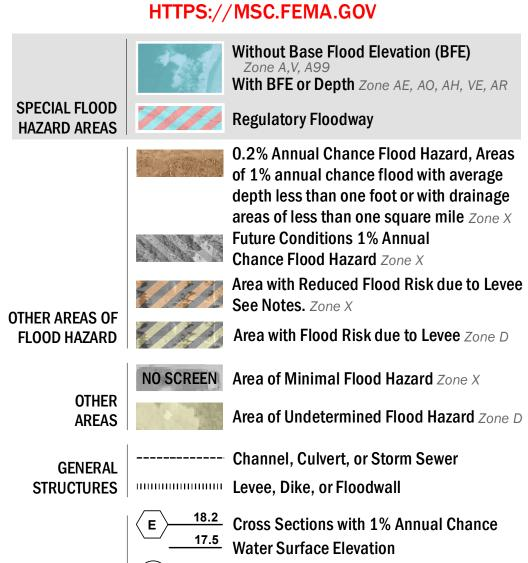


FLOOD HAZARD INFORMATION

SEE FIS REPORT FOR DETAILED LEGEND AND INDEX MAP FOR FIRM PANEL LAYOUT THE INFORMATION DEPICTED ON THIS MAP AND SUPPORTING DOCUMENTATION ARE ALSO AVAILABLE IN DIGITAL FORMAT AT



(8)---- Coastal Transect

OTHER

FEATURES

— -- Coastal Transect Baseline

Hydrographic Feature

Jurisdiction Boundary

---- 513 --- Base Flood Elevation Line (BFE)

Limit of Study


NOTES TO USERS

For information and questions about this Flood Insurance Rate Map (FIRM), available products associated with this FIRM, including historic versions, the currecnt map date for each FIRM panel, how to order products, or the National Flood Insurance Program (NFIP) in general, please call the FEMA Map Information eXchange at 1-877-FEMA-MAP (1-877-336-2627) or visit the FEMA Flood Map Service Center website at https://msc.fema.gov. Available products may include previously issued Letters of Map Change, a Flood Insurance Study Report, and/or digital versions of this map. Many of these products can be ordered or obtained directly from the website.

Communities annexing land on adjacent FIRM panels must obtain a current copy of the adjacent panel as well as the current FIRM Index. These may be ordered directly from the Map Service Center at the number listed above. For community and countywide map dates refer to the Flood Insurance Study report for this jurisdiction. To determine if flood insurance is available in the community, contact your Insurance agent or call the National Flood Insurance Program at 1-800-638-6620.

Base map information shown on this FIRM was provided in digital format by the Iowa Department of Natural Resources and Iowa Department of Transportation, dated 2018 or earlier.

SCALE



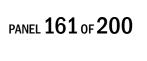
PANEL LOCATOR



National Flood Insurance Program FEMA SZONEX

NATIONAL FLOOD INSURANCE PROGRAM

FLOOD INSURANCE RATE MAP OSCEOLA COUNTY, IOWA and Incorporated Areas



Panel Contains: NUMBER PANEL SUFFIX 0161

COMMUNITY MELVIN, CITY OF 190776 OSCEOLA COUNTY 190896

PRELIMINARY

0161

6/26/2019

VERSION NUMBER 2.4.3.0 **MAP NUMBER** 19143C0161C **EFFECTIVE DATE**