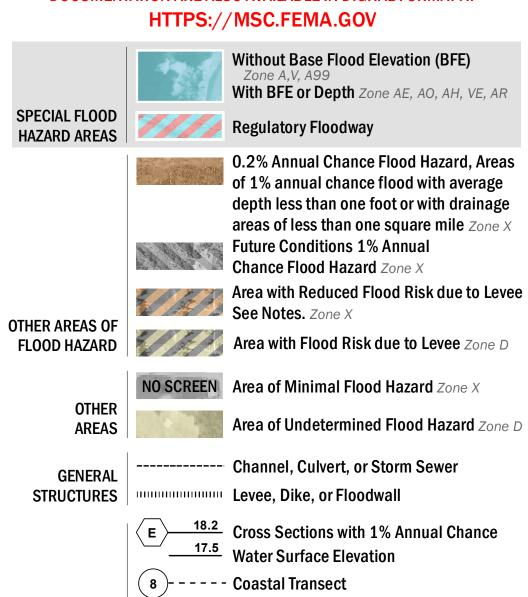


SEE FIS REPORT FOR DETAILED LEGEND AND INDEX MAP FOR FIRM PANEL LAYOUT
THE INFORMATION DEPICTED ON THIS MAP AND SUPPORTING
DOCUMENTATION ARE ALSO AVAILABLE IN DIGITAL FORMAT AT



— -- Coastal Transect Baseline

Hydrographic Feature

Jurisdiction Boundary

---- 513 --- Base Flood Elevation Line (BFE)

Limit of Study

OTHER


FEATURES

For information and questions about this Flood Insurance Rate Map (FIRM), available products associated with this FIRM, including historic versions, the currecnt map date for each FIRM panel, how to order products, or the National Flood Insurance Program (NFIP) in general, please call the FEMA Map Information eXchange at 1-877-FEMA-MAP (1-877-336-2627) or visit the FEMA Flood Map Service Center website at https://msc.fema.gov. Available products may include previously issued Letters of Map Change, a Flood Insurance Study Report, and/or digital versions of this map. Many of these products can be ordered or obtained directly from the website.

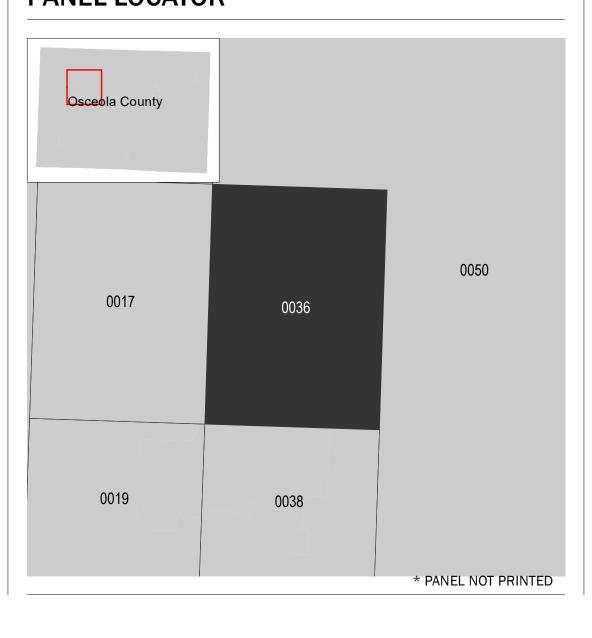
Communities annexing land on adjacent FIRM panels must obtain a current copy of the adjacent panel as well as the current FIRM Index. These may be ordered directly from the Map Service Center at the number listed above. For community and countywide map dates refer to the Flood Insurance Study report for this jurisdiction. To determine if flood insurance is available in the community, contact your Insurance agent or call the National Flood Insurance Program at 1-800-638-6620.

Flood Insurance Program at 1-800-638-6620.

Base map information shown on this FIRM was provided in digital format by the Iowa Department of Natural Resources and Iowa Department of Transportation, dated 2018 or earlier.



PANEL LOCATOR



National Flood Insurance Program

NATIONAL FLOOD INSURANCE PROGRAM

OSCEOLA COUNTY, IOWA and Incorporated Areas

PANEL 36 OF 200

FEN

Panel Contains:

COMMUNITY

OSCEOLA COUNTY
SIBLEY, CITY OF

NUMBER
PANEL
O036
C
0036
C
0036
C

PRELIMINARY 6/26/2019

VERSION NUMBER
2.4.3.0

MAP NUMBER
19143C0036C

EFFECTIVE DATE