

91° 07' 30"

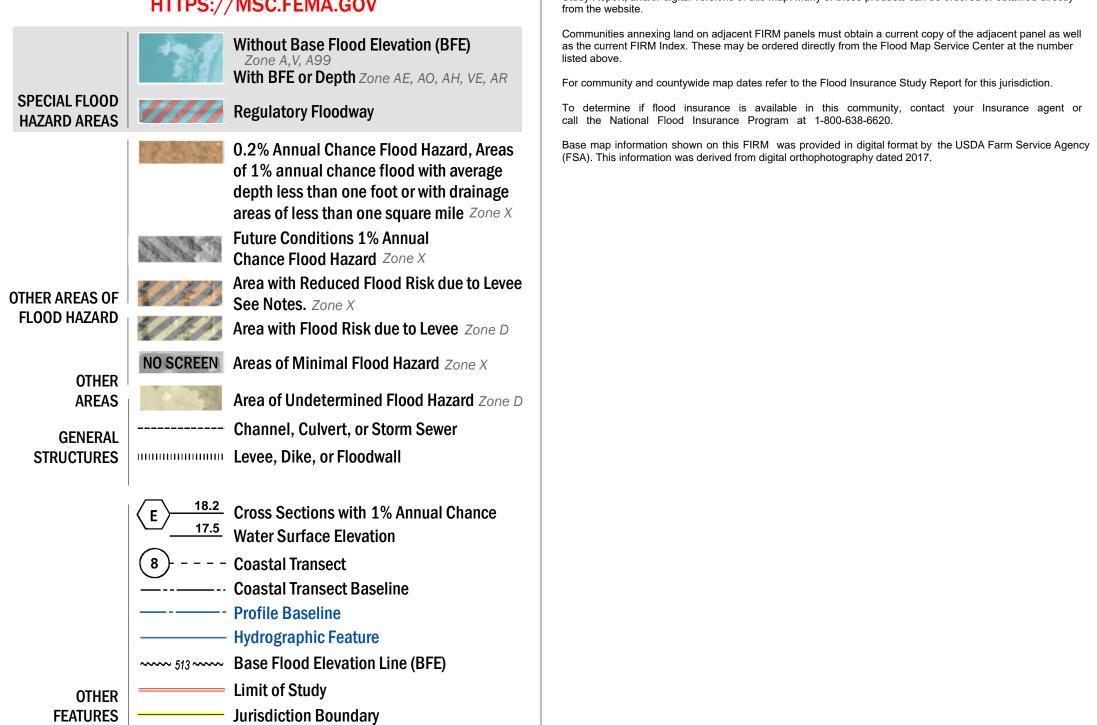
FLOOD HAZARD INFORMATION

FEATURES

SEE FIS REPORT FOR DETAILED LEGEND AND INDEX MAP FOR FIRM PANEL LAYOUT THE INFORMATION DEPICTED ON THIS MAP AND SUPPORTING **DOCUMENTATION ARE ALSO AVAILABLE IN DIGITAL FORMAT AT** HTTPS://MSC.FEMA.GOV

41° 00' 00"

91° 15' 00"



NOTES TO USERS

For information and questions about this Flood Insurance Rate Map (FIRM), available products associated with


this FIRM, including historic versions, the current map date for each FIRM panel, how to order products, or the

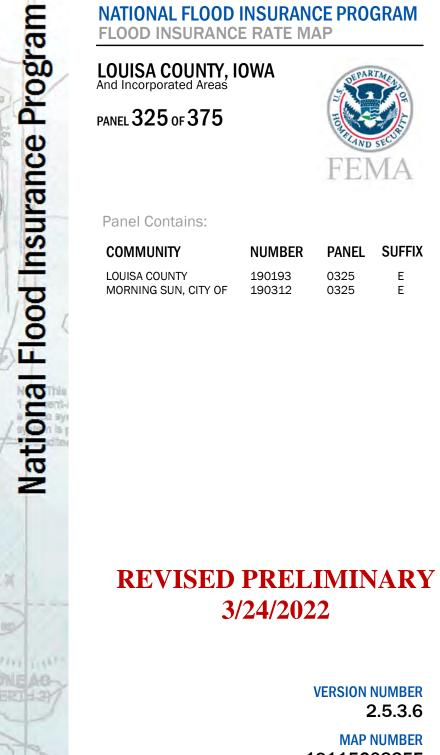
National Flood Insurance Program (NFIP) in general, please call the FEMA Mapping Insurance eXchange at 1-877-FEMA-MAP (1-877-336-2627) or visit the FEMA Flood Map Service Center website at https://

msc.fema.gov. Available products may include previously issued Letters of Map Change, a Flood Insurance

Study Report, and/or digital versions of this map. Many of these products can be ordered or obtained directly

SCALE





19115C0325E

Е

EFFECTIVE DATE