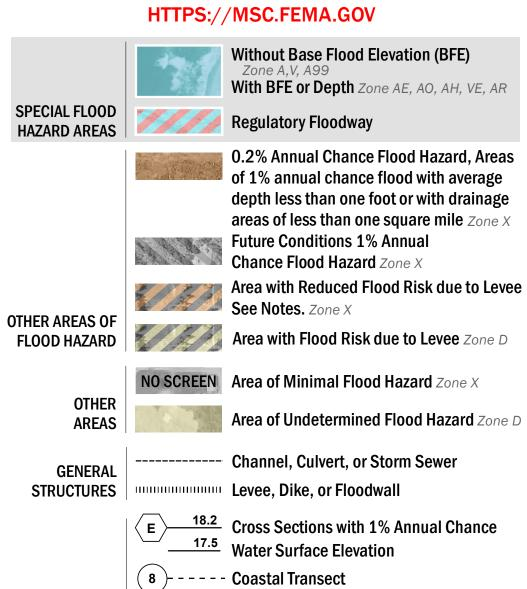


SEE FIS REPORT FOR DETAILED LEGEND AND INDEX MAP FOR FIRM PANEL LAYOUT THE INFORMATION DEPICTED ON THIS MAP AND SUPPORTING DOCUMENTATION ARE ALSO AVAILABLE IN DIGITAL FORMAT AT



— -- Coastal Transect Baseline

— - Profile Baseline

Hydrographic Feature

**Jurisdiction Boundary** 

**Base Flood Elevation Line (BFE)** 

Limit of Study

OTHER

**FEATURES** 

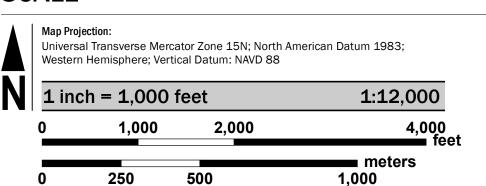
For information and questions about this Flood Insurance Rate Map (FIRM), available products associated with this FIRM, including historic versions, the current map date for each FIRM panel, how to order products, or the National Flood Insurance Program (NFIP) in general, please call the FEMA Mapping Insurance eXchange at 1-877-FEMA-MAP (1-877-336-267) or visit the FEMA Flood Map Service Center website at https://www.news.com/particles/partic https://msc.fema.gov. Available products may include previously issued Letters of Map Change, a Flood Insurance Study Report, and/or digital versions of this map. Many of these products can be ordered or obtained

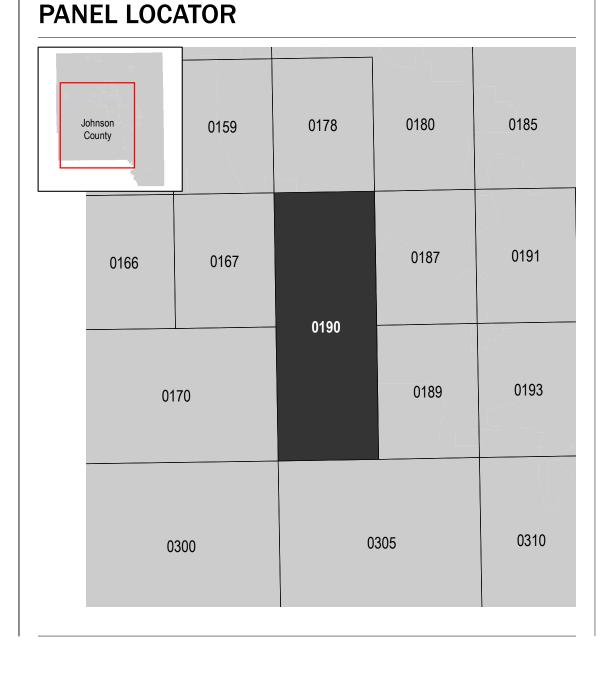
Communities annexing land on adjacent FIRM panels must obtain a current copy of the adjacent panel as well as the current FIRM Index. These may be ordered directly from the Flood Map Service Center at the number listed

For community and countywide map dates refer to the Flood Insurance Study Report for this jurisdiction.

To determine if flood insurance is available in this community, contact your Insurance agent or call the National Flood Insurance Program at 1-800-638-6620.

Base map information shown on this FIRM was derived from digital orthophotography collected by the National Agriculture Imagery Program. This imagery was flown in 2019.





NATIONAL FLOOD INSURANCE PROGRAM FLOOD INSURANCE RATE MAP

JOHNSON COUNTY, IOWA and Incorporated Areas

PANEL 190 of 450

**Panel Contains:** COMMUNITY CORALVILLE, CITY OF IOWA CITY, CITY OF JOHNSON COUNTY

National Flood Insurance Program

FEMA

NUMBER PANEL SUFFIX 190169 190171 190882 0190 0190 0190

**REVISED PRELIMINARY** 4/20/2022

> **VERSION NUMBER** 2.6.4.0 **MAP NUMBER** 19103C0190F MAP REVISED