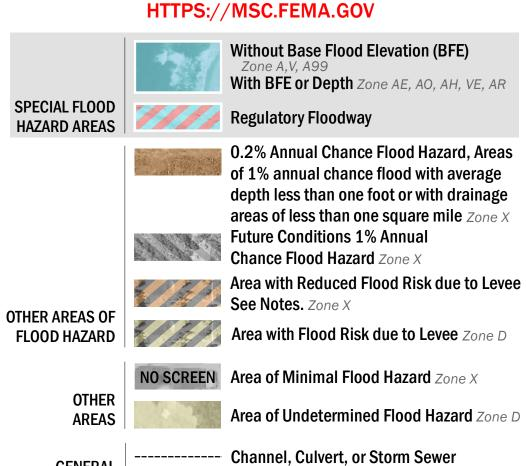


## FLOOD HAZARD INFORMATION

SEE FIS REPORT FOR DETAILED LEGEND AND INDEX MAP FOR FIRM PANEL LAYOUT THE INFORMATION DEPICTED ON THIS MAP AND SUPPORTING DOCUMENTATION ARE ALSO AVAILABLE IN DIGITAL FORMAT AT



**GENERAL** STRUCTURES Levee, Dike, or Floodwall 18.2 Cross Sections with 1% Annual Chance 17.5 Water Surface Elevation

8 ---- Coastal Transect — -- Coastal Transect Baseline —- Profile Baseline - Hydrographic Feature **Base Flood Elevation Line (BFE)** Limit of Study OTHER **Jurisdiction Boundary FEATURES** 

## **NOTES TO USERS**

For information and questions about this Flood Insurance Rate Map (FIRM), available products associated with this FIRM, including historic versions, the current map date for each FIRM panel, how to order products, or the National Flood Insurance Program (NFIP) in general, please call the FEMA Map Information eXchange at 1-877-FEMA-MAP (1-877-336-2627) or visit the FEMA Flood Map Service Center website at https://msc.fema.gov. Available products may include previously issued Letters of Map Change, a Flood Insurance Study Report, and/or digital versions of this map. Many of these products can be ordered or obtained directly from the website.


the current FIRM Index. These may be ordered directly from the Flood Map Service Center at the number listed

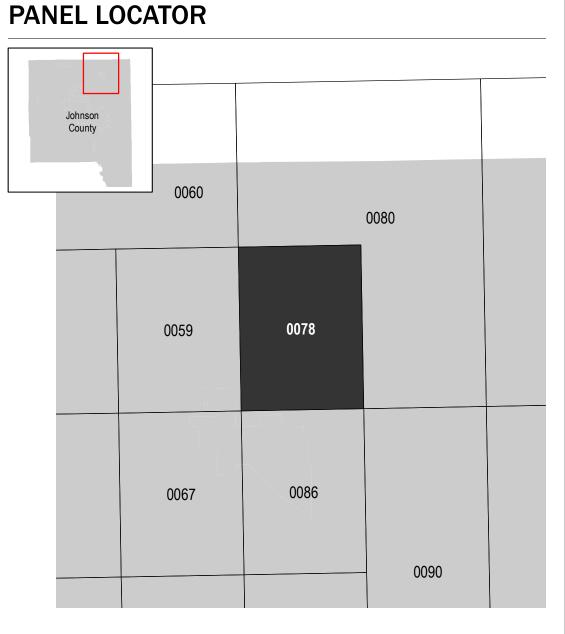
Communities annexing land on adjacent FIRM panels must obtain a current copy of the adjacent panel as well as

For community and countywide map dates refer to the Flood Insurance Study Report for this jurisdiction. To determine if flood insurance is available in this community, contact your Insurance agent or call the National Flood Insurance Program at 1-800-638-6620.

Base map information shown on this FIRM was derived from digital orthophotography collected by the Iowa Geological and Water Survey, Department of Natural Resources. This imagery was flown in 2010.

# **SCALE**





# NATIONAL FLOOD INSURANCE PROGRAM

**JOHNSON COUNTY, IOWA** 

FLOOD INSURANCE RATE MAP

PANEL 78 OF 450



**Panel Contains:** COMMUNITY JOHNSON COUNTY SOLON, CITY OF

National Flood Insurance Program

FEMA

SZONEX

NUMBER PANEL SUFFIX 190882 190432

**PRELIMINARY** 1/23/2020

> **VERSION NUMBER** 2.6.3.0 **MAP NUMBER** 19103C0078F MAP REVISED