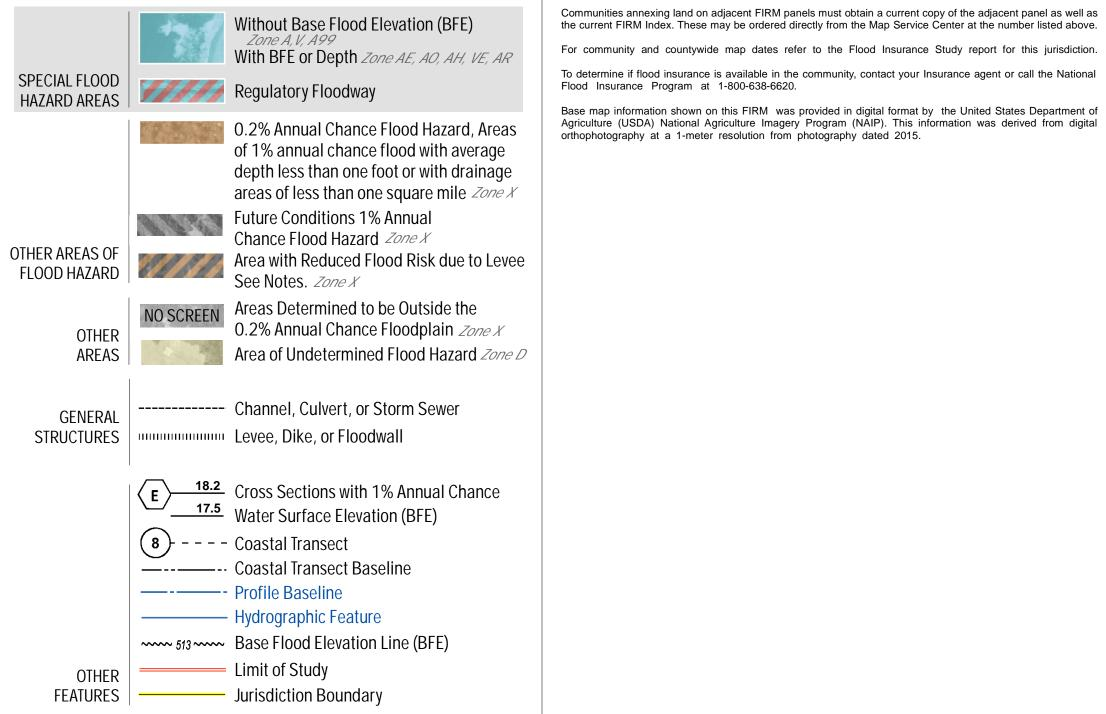


<sup>2</sup>84<sup>000m</sup>E

95° 31' 52.5"

#### FLOOD HAZARD INFORMATION

#### SEE FIS REPORT FOR ZONE DESCRIPTIONS AND INDEX MAP THE INFORMATION DEPICTED ON THIS MAP AND SUPPORTING DOCUMENTATION ARE ALSO AVAILABLE IN DIGITAL FORMAT AT HTTP://MSC.FEMA.GOV



# NOTES TO USERS


For information and questions about this map, available products associated with this FIRM including historic versions of this FIRM, how to order products or the National Flood Insurance Program in general, please call the FEMA Map Information eXchange at 1-877-FEMA-MAP (1-877-336-2627) or visit the FEMA Map Service Center website at http://msc.fema.gov. Available products may include previously issued Letters of Map Change, a Flood Insurance Study Report, and/or digital versions of this map. Many of these products can be ordered or obtained directly from the website. Users may determine the current map date for each FIRM panel by visiting the FEMA Map Service Center website or by calling the FEMA Map Information eXchange.

For community and countywide map dates refer to the Flood Insurance Study report for this jurisdiction.

To determine if flood insurance is available in the community, contact your Insurance agent or call the National Flood Insurance Program at 1-800-638-6620.

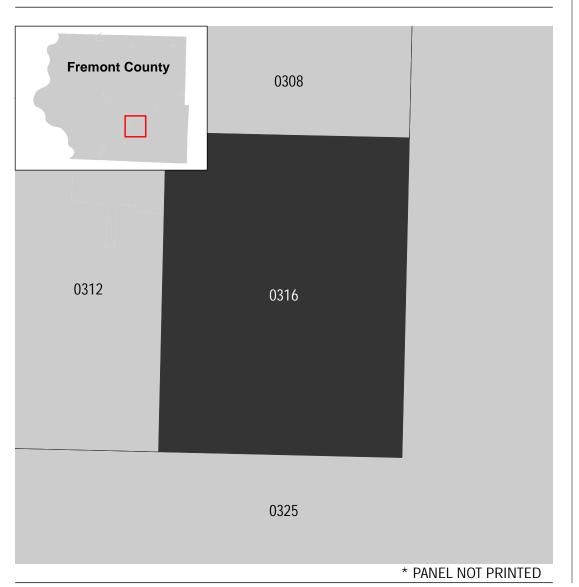
Base map information shown on this FIRM was provided in digital format by the United States Department of Agriculture (USDA) National Agriculture Imagery Program (NAIP). This information was derived from digital orthophotography at a 1-meter resolution from photography dated 2015.

## SCALE



# PANEL LOCATOR

<sup>2</sup>85<sup>000m</sup>E



National Flood Insurance Program NATIONAL FLOOD INSURANCE PROGRAM **FEMA** FLOOD INSURANCE RATE MAP FREMONT COUNTY, IOWA And Incorporated Areas PANEL 316 of 500Panel Contains: COMMUNITY NUMBER FREMONT COUNTY 190868 **PRELIMINARY** - Armin 06/29/2018 19071C0316D

FEMA

PANEL SUFFIX

**VERSION NUMBER** 

2.4.3.5

MAP NUMBER

**EFFECTIVE DATE** 

D

0316