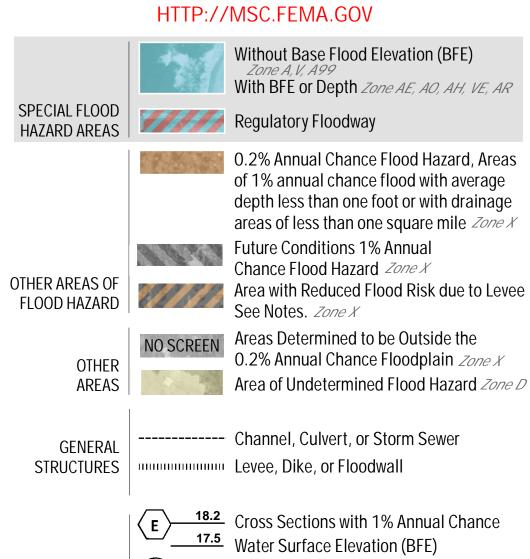


SEE FIS REPORT FOR ZONE DESCRIPTIONS AND INDEX MAP THE INFORMATION DEPICTED ON THIS MAP AND SUPPORTING DOCUMENTATION ARE ALSO AVAILABLE IN DIGITAL FORMAT AT



- - - Coastal Transect

—-- Profile Baseline

OTHER

FEATURES

—-- Coastal Transect Baseline

Hydrographic Feature

Jurisdiction Boundary

----- Base Flood Elevation Line (BFE)

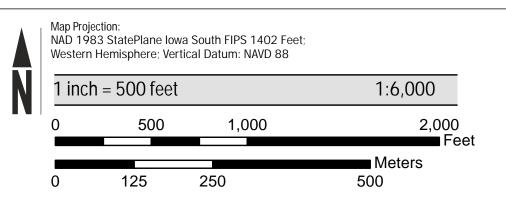
Limit of Study

For information and questions about this map, available products associated with this FIRM including historic versions of this FIRM, how to order products or the National Flood Insurance Program in general, please call the FEMA Map Information eXchange at 1-877-FEMA-MAP (1-877-336-2627) or visit the FEMA Map Service Center website at http://msc.fema.gov. Available products may include previously issued Letters of Map Change, a Flood Insurance Study Report, and/or digital versions of this map. Many of these products can be ordered or obtained directly from the website. Users may determine the current map date for each FIRM panel by visiting the FEMA Map Service Center website or by calling the FEMA Map Information eXchange.

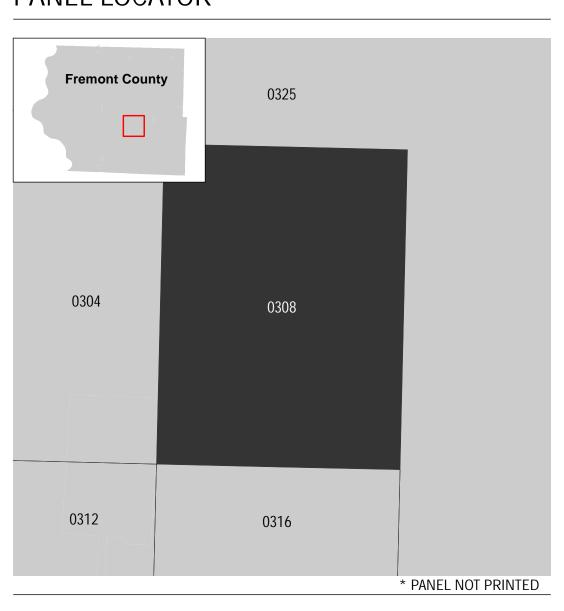
Communities annexing land on adjacent FIRM panels must obtain a current copy of the adjacent panel as well as the current FIRM Index. These may be ordered directly from the Map Service Center at the number listed above. For community and countywide map dates refer to the Flood Insurance Study report for this jurisdiction.

To determine if flood insurance is available in the community, contact your Insurance agent or call the National Flood Insurance Program at 1-800-638-6620.

Base map information shown on this FIRM was provided in digital format by the United States Department of Agriculture (USDA) National Agriculture Imagery Program (NAIP). This information was derived from digital orthophotography at a 1-meter resolution from photography dated 2015.



PANEL LOCATOR



HENT HER PROGRAM FLOOR Insurance Program

NATIONAL FLOOD INSURANCE PROGRAM

FREMONT COUNTY, IOWA
And Incorporated Areas

PANEL 308 OF 500



Panel Contains:			
COMMUNITY	NUMBER	PANEL	SUFFIX
FREMONT COUNTY RIVERTON, CITY OF	190868 190393	0308 0308	D D

PRELIMINARY 06/29/2018

VERSION NUMBER
2.4.3.5

MAP NUMBER
19071C0308D

EFFECTIVE DATE