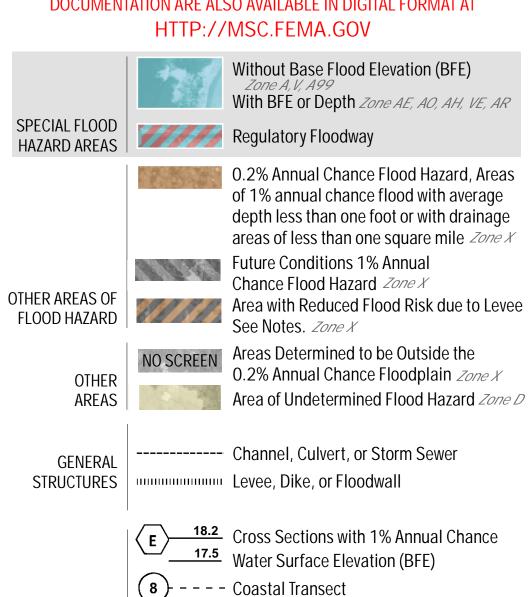


SEE FIS REPORT FOR ZONE DESCRIPTIONS AND INDEX MAP THE INFORMATION DEPICTED ON THIS MAP AND SUPPORTING DOCUMENTATION ARE ALSO AVAILABLE IN DIGITAL FORMAT AT



—-- Coastal Transect Baseline

Hydrographic Feature

Jurisdiction Boundary

----- Base Flood Elevation Line (BFE)

Limit of Study

—-- Profile Baseline

OTHER

**FEATURES** 

For information and questions about this map, available products associated with this FIRM including historic versions of this FIRM, how to order products or the National Flood Insurance Program in general, please call the FEMA Map Information eXchange at 1-877-FEMA-MAP (1-877-336-2627) or visit the FEMA Map Service Center website at http://msc.fema.gov. Available products may include previously issued Letters of Map Change, a Flood Insurance Study Report, and/or digital versions of this map. Many of these products can be ordered or obtained directly from the website. Users may determine the current map date for each FIRM panel by visiting the FEMA Map Service Center website or by calling the FEMA Map Information eXchange.

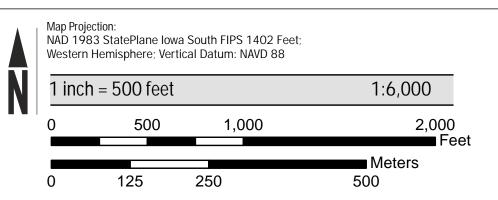
Communities annexing land on adjacent FIRM panels must obtain a current copy of the adjacent panel as well as the current FIRM Index. These may be ordered directly from the Map Service Center at the number listed above. For community and countywide map dates refer to the Flood Insurance Study report for this jurisdiction. To determine if flood insurance is available in the community, contact your Insurance agent or call the National Flood Insurance Program at 1-800-638-6620.

Base map information shown on this FIRM was provided in digital format by the United States Department of Agriculture (USDA) National Agriculture Imagery Program (NAIP). This information was derived from digital orthophotography at a 1-meter resolution from photography dated 2015.

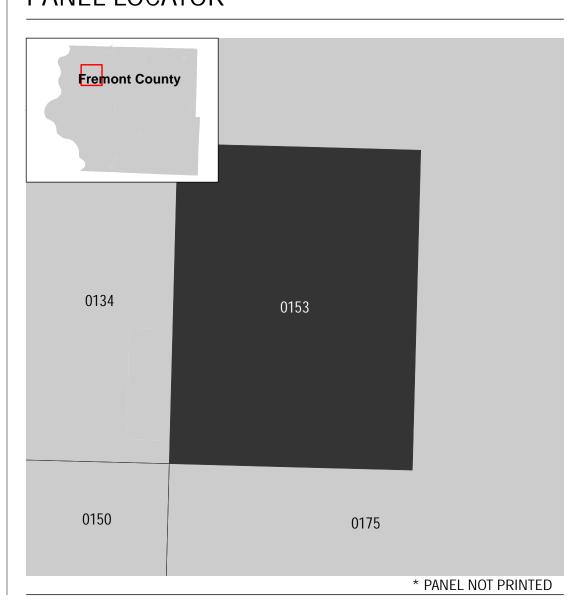
> ATTENTION: The levee, dike or other structure that impacts flood hazards inside this boundary has not been shown to comply with Section 65.10 of the NFIP Regulations. As such, this FIRM panel will be revised at a later date to update the flood hazard information assosciated with this structure. The flood hazard data inside this boundary on the FIRM panel has been republished from the previous effective

NGVD 29 to NAVD 88.

(historic) FIRM for this area, after being converted from



## PANEL LOCATOR



## National Flood Insurance Program FEMA FLOOD INSURANCE RATE MAP FREMONT COUNTY, IOWA And Incorporated Areas PANEL 153 OF 500 Panel Contains: COMMUNITY NUMBER PANEL SUFFIX FREMONT COUNTY 190868 THURMAN, TOWN OF 190394 0153

## **PRELIMINARY** 06/29/2018

NATIONAL FLOOD INSURANCE PROGRAM

**VERSION NUMBER** 2.4.3.5 MAP NUMBER 19071C0153D **EFFECTIVE DATE**