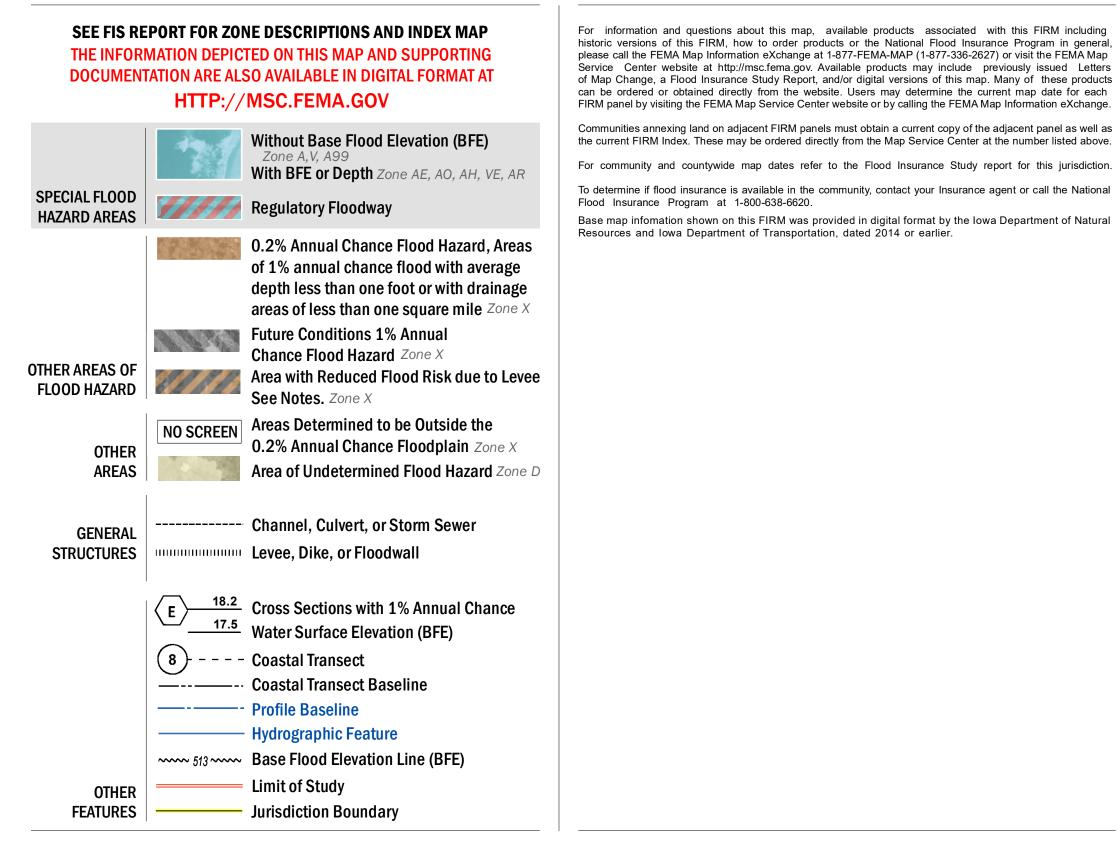


91° 03' 45"


91° 00' 00"

FLOOD HAZARD INFORMATION

NOTES TO USERS

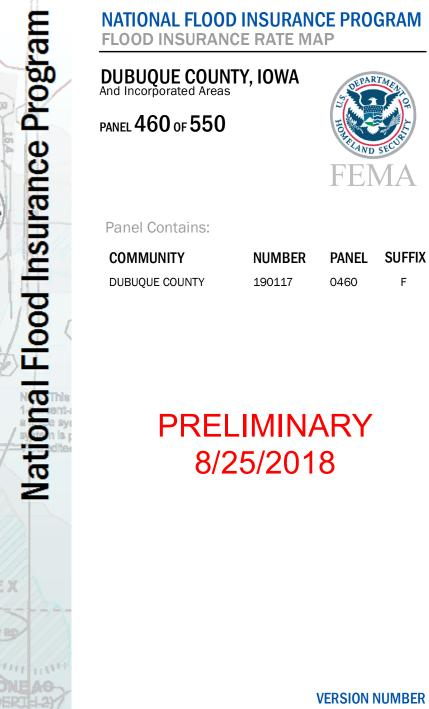


SCALE









FEMA

2.4.3.0 MAP NUMBER

19061C0460F

MAP REVISED

F