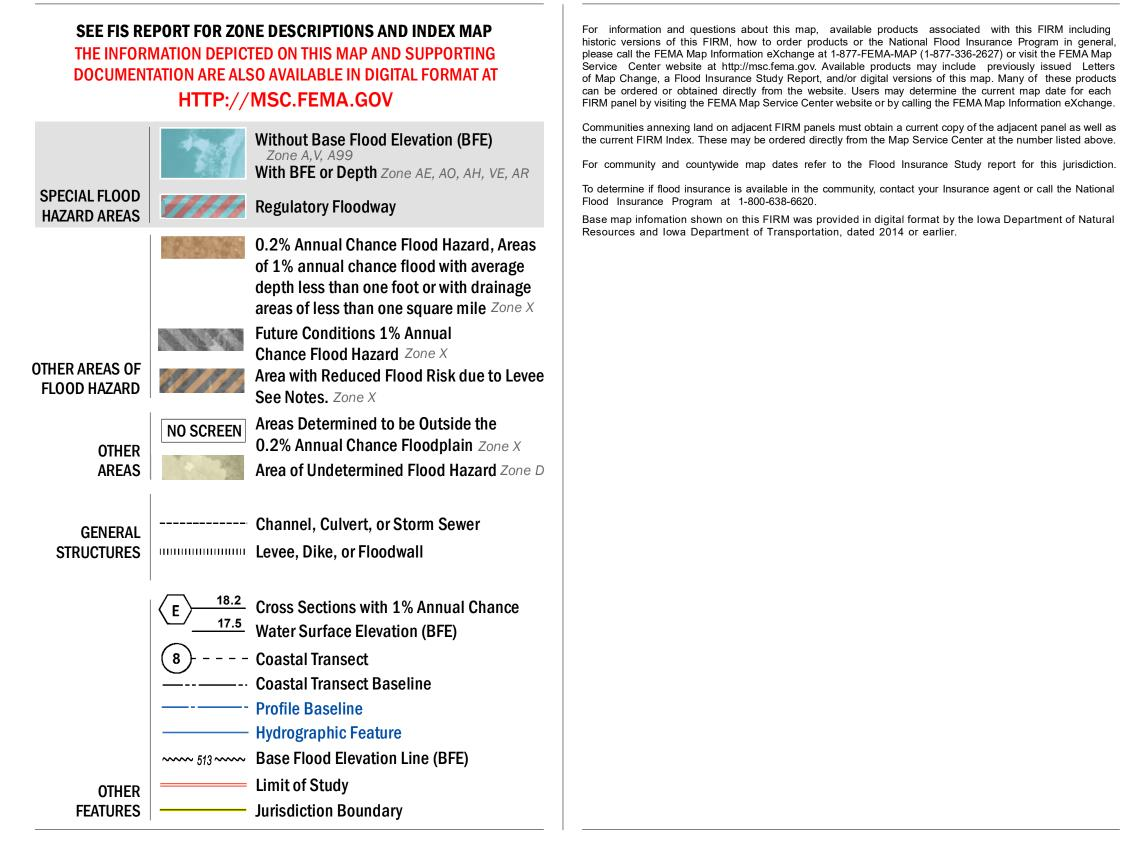


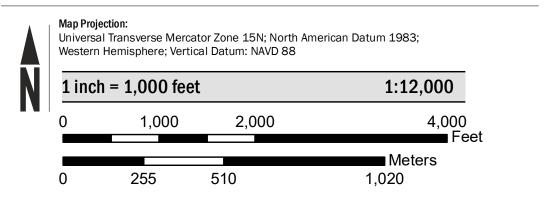
91° 03' 45"

FLOOD HAZARD INFORMATION

NOTES TO USERS

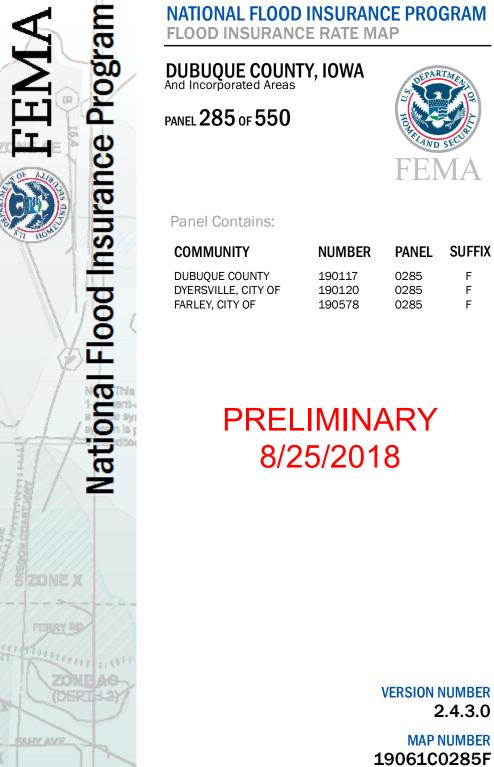


SCALE



PANEL LOCATOR





MAP REVISED

2.4.3.0

F

F