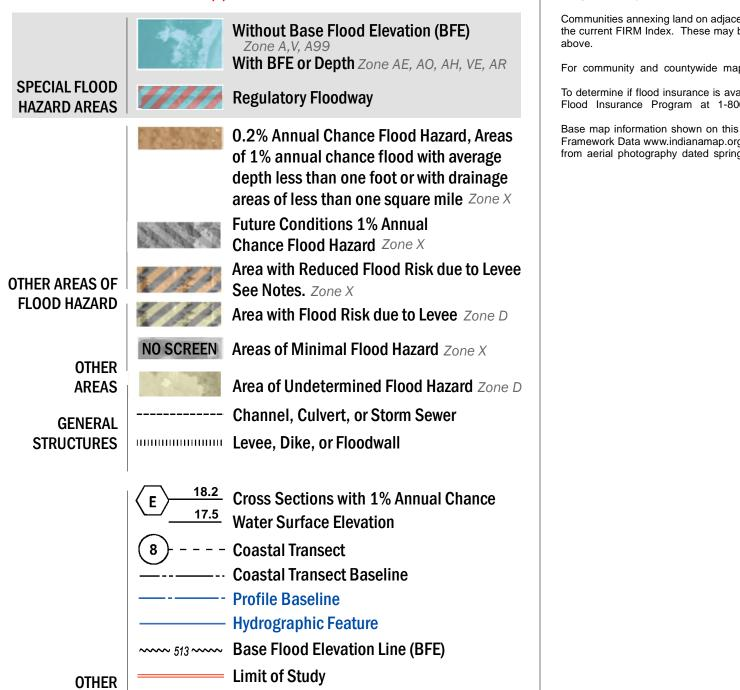


### <sup>5</sup>27<sup>000m</sup>E <sup>5</sup>26<sup>000m</sup>E <sup>5</sup>25<sup>000</sup> <sup>5</sup>22<sup>000m</sup>E <sup>5</sup>23<sup>00</sup> <sup>m</sup>E <sup>5</sup>24<sup>000m</sup>E

## **FLOOD HAZARD INFORMATION**

### SEE FIS REPORT FOR DETAILED LEGEND AND INDEX MAP FOR FIRM PANEL LAYOUT THE INFORMATION DEPICTED ON THIS MAP AND SUPPORTING DOCUMENTATION ARE ALSO AVAILABLE IN DIGITAL FORMAT AT HTTPS://MSC.FEMA.GOV



FEATURES	<b>——</b> Jurisdiction Boundary
----------	---------------------------------

# NOTES TO USERS

For information and questions about this Flood Insurance Rate Map (FIRM), available products associated with this FIRM, including historic versions, the current map date for each FIRM panel, how to order products, or the National Flood Insurance Program (NFIP) in general, please call the FEMA Map Information eXchange at 1-877-FEMA-MAP (1-877-336-2627) or visit the FEMA Flood Map Service Center website at https://msc.fema.gov. Available products may include previously issued Letters of Map Change, a Flood Insurance Study Report, and/or digital versions of this map. Many of these products can be ordered or obtained directly from the website.


Communities annexing land on adjacent FIRM panels must obtain a current copy of the adjacent panel as well as the current FIRM Index. These may be ordered directly from the Flood Map Service Center at the number listed

For community and countywide map dates refer to the Flood Insurance Study Report for this jurisdiction.

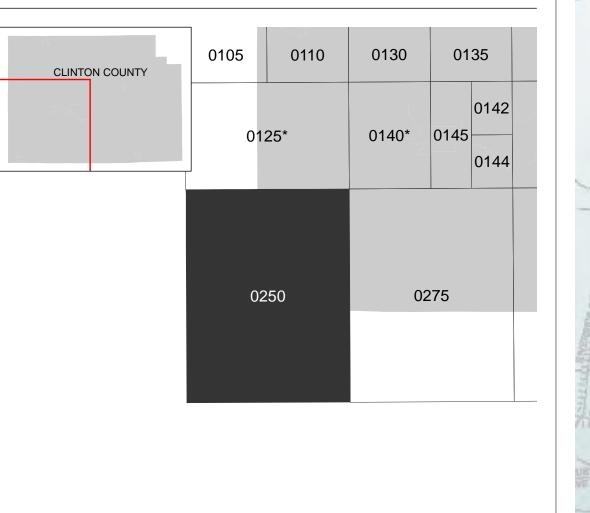
To determine if flood insurance is available in this community, contact your Insurance agent or call the National Flood Insurance Program at 1-800-638-6620.

Base map information shown on this FIRM was derived from the 2016 Indiana Orthophotography (IndianaMap Framework Data www.indianamap.org). This information was photogrammetrically compiled at a scale of 1:1200 from aerial photography dated spring 2016.

# SCALE



# PANEL LOCATOR



National Flood Insurance Program FEMA NATIONAL FLOOD INSURANCE PROGRAM FLOOD INSURANCE RATE MAP CLINTON COUNTY, INDIANA And Incorporated Areas PANEL 250 of 350Panel Contains: COMMUNITY NUMBER CLINTON COUNTY 180029 COLFAX, TOWN OF 185270 S ZONE X

- <sup>44</sup>46<sup>000m</sup>N

\* PANEL NOT PRINTED



- ENA

PANEL SUFFIX

D

D

0250

0250

2.6.3.6

MAP NUMBER 18023C0250D

**EFFECTIVE DATE**