

89°46'0"W

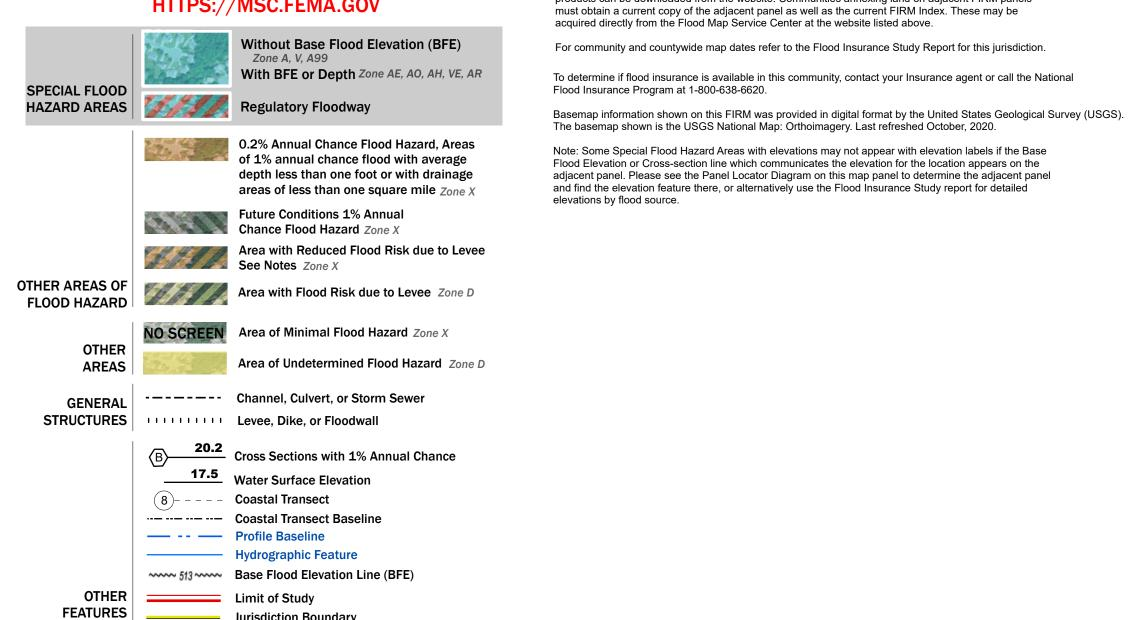
## **FLOOD HAZARD INFORMATION**

# **NOTES TO USERS**

For information and questions about this Flood Insurance Rate Map (FIRM), available effective flood hazard

information for your community, or the National Flood Insurance Program (NFIP) in general, please call the FEMA Mapping and Insurance Information eXchange at 1-877-FEMA-MAP (1-877-336-2627) or visit the FEMA Flood Map Service Center website at https://msc.fema.gov. Available products may include previously issued Letters of Map Change, a Flood Insurance Study Report, and/or digital versions of this map. Many of these products can be downloaded from the website. Communities annexing land on adjacent FIRM panels


SEE FIS REPORT FOR DETAILED LEGEND AND INDEX MAP FOR FIRM PANEL LAYOUT THE INFORMATION DEPICTED ON THIS MAP AND SUPPORTING DOCUMENTATION ARE ALSO AVAILABLE IN DIGITAL FORMAT AT HTTPS://MSC.FEMA.GOV



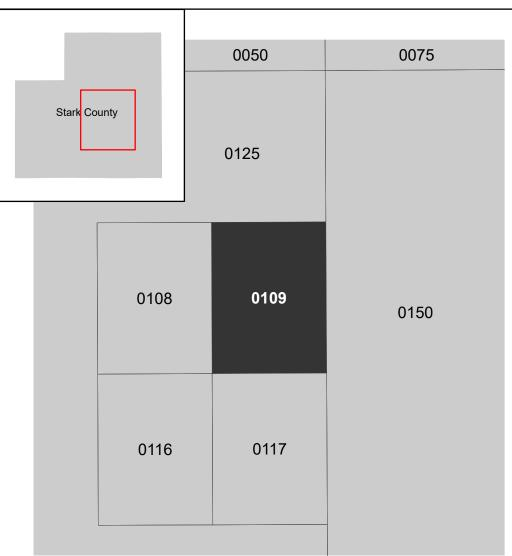
Jurisdiction Boundary 

### SCALE

89°46'0"W



#### PANEL LOCATOR



NATIONAL FLOOD INSURANCE PROGRAM FLOOD INSURANCE RATE MAP

National Flood Insurance Program **STARK COUNTY** ILLINOIS AND INCORPORATED AREAS



#### **Panel Contains:**

**FEMA** 

COMMUNITY	NUMBER	PANEL	SUFFIX
STARK COUNTY UNINCORPORATED	170613	0109	С
AREAS CITY OF WYOMING	170615	0109	с

MAP NUMBER 17175C0109C EFFECTIVE DATE Prelim Issue Date: 12/15/2022