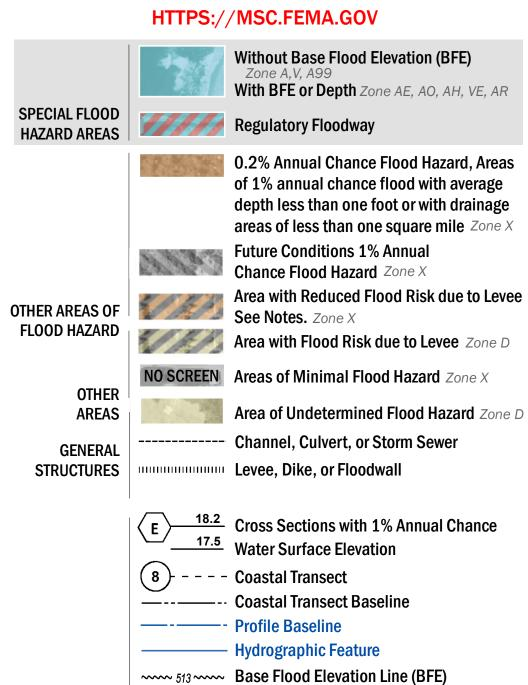


## FLOOD HAZARD INFORMATION

SEE FIS REPORT FOR DETAILED LEGEND AND INDEX MAP FOR FIRM PANEL LAYOUT THE INFORMATION DEPICTED ON THIS MAP AND SUPPORTING DOCUMENTATION ARE ALSO AVAILABLE IN DIGITAL FORMAT AT



**Limit of Study** 

**Jurisdiction Boundary** 

OTHER

**FEATURES** 

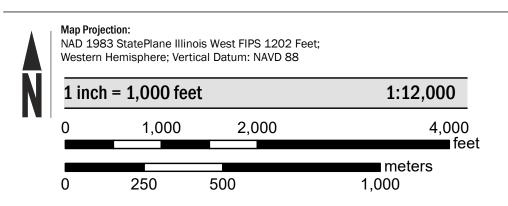
## **NOTES TO USERS**

For information and questions about this Flood Insurance Rate Map (FIRM), available products associated with this FIRM, including historic versions, the current map date for each FIRM panel, how to order products, or the National Flood Insurance Program (NFIP) in general, please call the FEMA Map Information eXchange at 1-877-FEMA-MAP (1-877-336-2627) or visit the FEMA Flood Map Service Center website at https://msc.fema.gov. Available products may include previously issued Letters of Map Change, a Flood Insurance Study Report, and/or digital versions of this map. Many of these products can be ordered or obtained directly from the website.

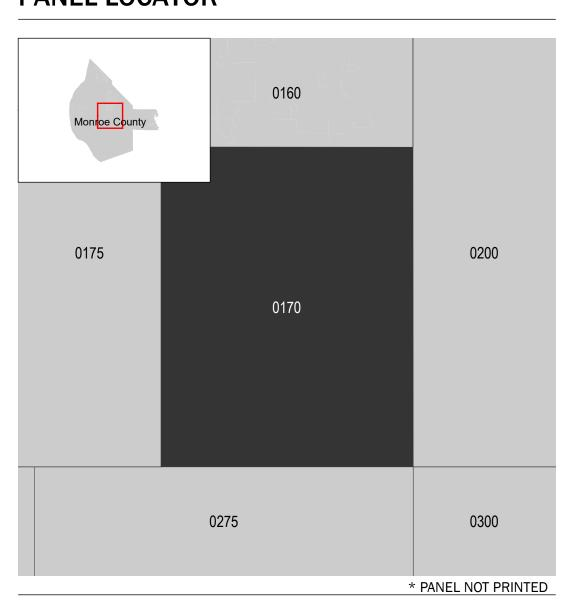
Communities annexing land on adjacent FIRM panels must obtain a current copy of the adjacent panel as well as the current FIRM Index. These may be ordered directly from the Flood Map Service Center at the number listed

For community and countywide map dates refer to the Flood Insurance Study Report for this jurisdiction. To determine if flood insurance is available in this community, contact your Insurance agent or call the National Flood Insurance Program at 1-800-638-6620.

Base map information shown on the FIRM was derived from multiple sources. Transportation line data and political boundaries for the City of Columbia were provided by the United States Census Bureau (USCB). Water features including HUC-8 boundaries, water features, and water lines were provided either by the United States Geological Survey (USGS) as a part of their National Hydrography Dataset or by the Illinois State Water Survey (ISWS). Aerial imagery was provided by the United States Department of Agriculture (USDA). Source data for levees were provided by the United States Army Corps of Engineers (USACE). Source data for the Professional Land Survey System (PLSS) and additional political boundaries were provided by the Illinois State Geological Survey (ISGS).



## PANEL LOCATOR



## NATIONAL FLOOD INSURANCE PROGRAM FLOOD INSURANCE RATE MAP

MONROE COUNTY, ILLINOIS PANEL 170 of 375

National Flood Insurance Program





COMMUNITY PANEL SUFFIX MONROE COUNTY 170509 WATERLOO, CITY OF 170512 0170

**PRELIMINARY** 7/15/2022

**VERSION NUMBER** 2.6.5.0 **MAP NUMBER** 17133C0170F **EFFECTIVE DATE**