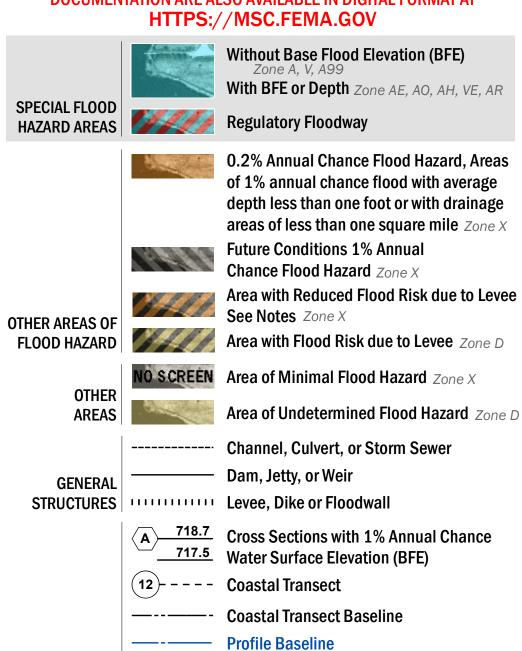


THE INFORMATION DEPICTED ON THIS MAP AND SUPPORTING DOCUMENTATION ARE ALSO AVAILABLE IN DIGITAL FORMAT AT



Hydrographic Feature

Jurisdiction Boundary

~~512**~~** Base Flood Elevation Line (BFE)

Limit of Study

OTHER

FEATURES

For information and questions about this Flood Insurance Rate Map (FIRM), available products associated with this FIRM, including historic versions, the current map date for each FIRM panel, how to order products, or the National Flood Insurance Program (NFIP) in general, please call the FEMA Mapping and Insurance eXchange at 1-877-FEMA-MAP (1-877-336-2627) or visit the FEMA Flood Map Service Center website at https://msc.fema.gov. Available products may include previously issued Letters of Map Change, a Flood Insurance Study Report, and/or digital versions of this map. Many of these products can be ordered or obtained directly from the website.

Communities annexing land on adjacent FIRM panels must obtain a current copy of the adjacent panel as well as the current FIRM Index. These may be ordered directly from the Flood Map Service Center at the number listed

Flood Insurance Program at 1-800-638-6620.

I ILLINOIS

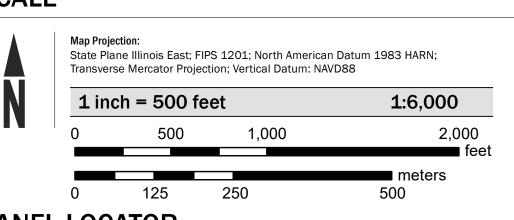
PRAIRIE RESEARCH INSTITUTE

Illinois State Water Survey

For community and countywide map dates refer to the Flood Insurance Study report for this jurisdiction. To determine if flood insurance is available in this community, contact your Insurance agent or call the National

Base map information shown on this FIRM was provided in digital format by the Cook County Board of Commissioners. This information was derived from digital orthoimagery at a spatial resolution of 0.5 foot from

aerial photography dated 2019.



PANEL LOCATOR

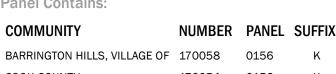
Cook County						
	0013	0014	0018	0019	0038	0039
0135*	0151	0152	0156	0157	0176	0177
	0153	0154	0158	0159	0178	0179
0142	0161	0162	0166	0167	0186	0187
0144	0163	0164	0168	0169	0188	0189
*PANEL NOT PRINTED						

FLOOD INSURANCE RATE MAP COOK COUNTY, ILLINOIS

and Incorporated Areas



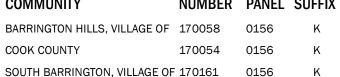




Panel Contains:

National Flood Insurance Program

FEMA



REVISED PRELIMINARY 11/18/2022

> **VERSION NUMBER** 2.6.3.6 **MAP NUMBER** 17031C0156K

> > **MAP REVISED**