

116°18'0"W

116°18'0"W

FLOOD HAZARD INFORMATION

NOTES TO USERS

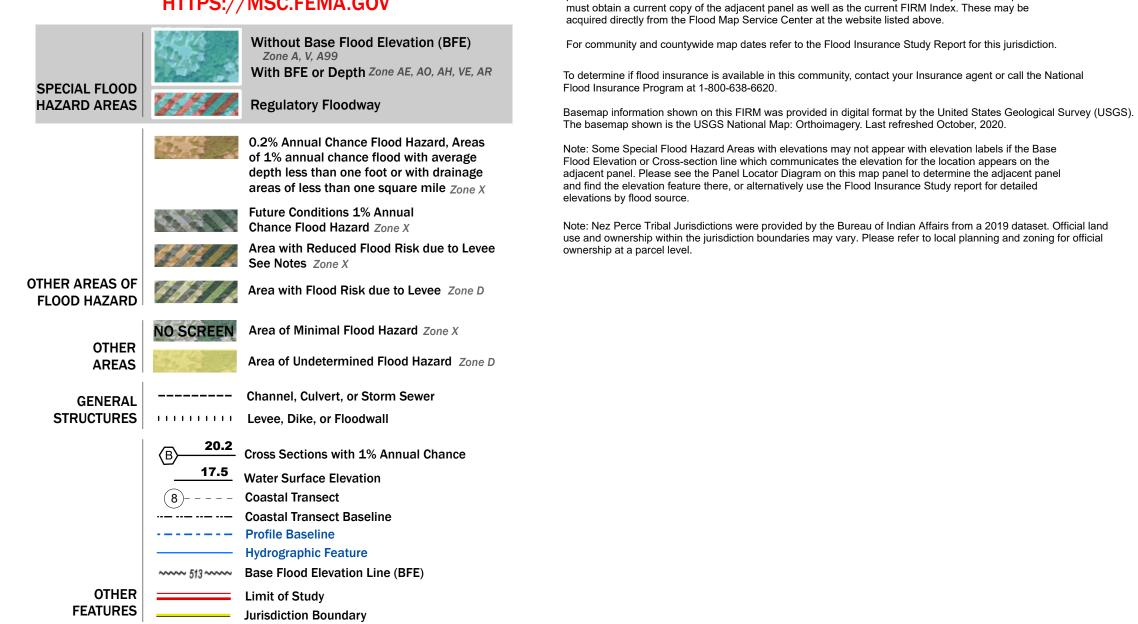
For information and questions about this Flood Insurance Rate Map (FIRM), available effective flood hazard

Service Center website at https://msc.fema.gov. Available products may include previously issued Letters of Map Change, a Flood Insurance Study Report, and/or digital versions of this map. Many of these


products can be downloaded from the website. Communities annexing land on adjacent FIRM panels

information for your community, or the National Flood Insurance Program (NFIP) in general, please call the FEMA Mapping and Insurance eXchange at 1-877-FEMA-MAP (1-877-336-2627) or visit the FEMA Flood Map

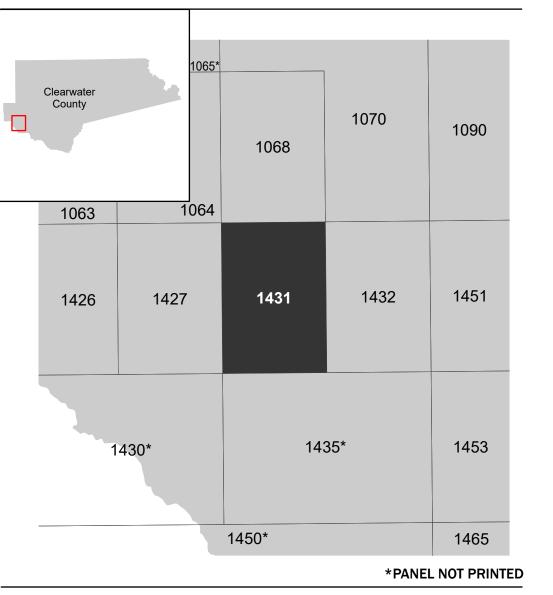
SEE FIS REPORT FOR DETAILED LEGEND AND INDEX MAP FOR FIRM PANEL LAYOUT THE INFORMATION DEPICTED ON THIS MAP AND SUPPORTING DOCUMENTATION ARE ALSO AVAILABLE IN DIGITAL FORMAT AT HTTPS://MSC.FEMA.GOV



SCALE



PANEL LOCATOR



NATIONAL FLOOD INSURANCE PROGRAM National Flood Insurance Program **FEMA** FLOOD INSURANCE RATE MAP **CLEARWATER COUNTY** IDAHO AND INCORPORATED AREAS **Panel Contains:** COMMUNITY NEZ PERCE TRIBE CITY OF OROFINO CLEARWATER COUNTY UNINCORPORATED AREAS 200

NUMBER PANEL SUFFIX 160056 1431 D 160047 1431 D 160046 1431 D

MAP NUMBER 16035C1431D **EFFECTIVE DATE** Prelim Issue Date: 07/19/2024