

46° 30'0.02" N, 116° 18'45.05" W

46° 30'0.02" N, 116° 16'52.55" W

116°18'0"W

FLOOD HAZARD INFORMATION

NOTES TO USERS

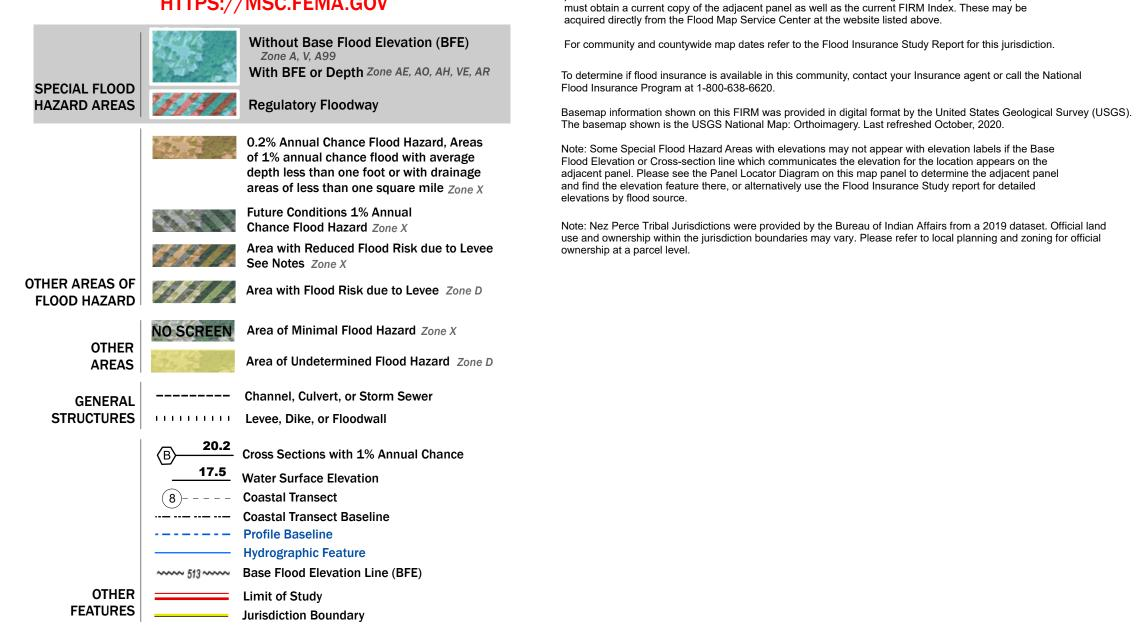
For information and questions about this Flood Insurance Rate Map (FIRM), available effective flood hazard

Service Center website at https://msc.fema.gov. Available products may include previously issued Letters of Map Change, a Flood Insurance Study Report, and/or digital versions of this map. Many of these

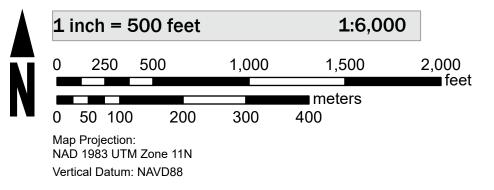
products can be downloaded from the website. Communities annexing land on adjacent FIRM panels

information for your community, or the National Flood Insurance Program (NFIP) in general, please call the FEMA Mapping and Insurance eXchange at 1-877-FEMA-MAP (1-877-336-2627) or visit the FEMA Flood Map

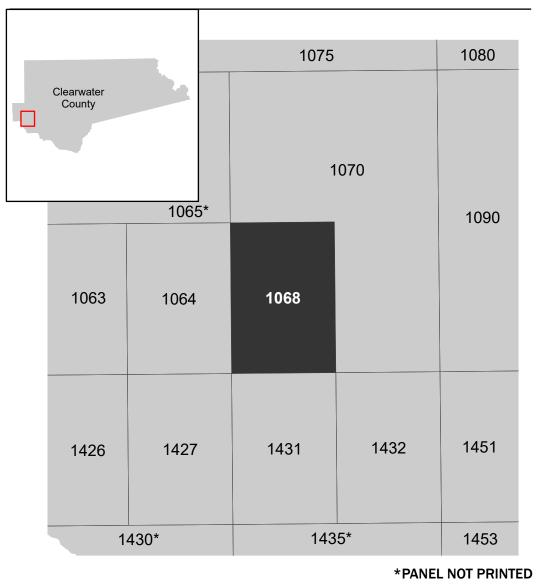
SEE FIS REPORT FOR DETAILED LEGEND AND INDEX MAP FOR FIRM PANEL LAYOUT THE INFORMATION DEPICTED ON THIS MAP AND SUPPORTING DOCUMENTATION ARE ALSO AVAILABLE IN DIGITAL FORMAT AT HTTPS://MSC.FEMA.GOV



SCALE



PANEL LOCATOR



NATIONAL FLOOD INSURANCE PROGRAM National Flood Insurance Program **FEMA** FLOOD INSURANCE RATE MAP **CLEARWATER COUNTY** IDAHO AND INCORPORATED AREAS **Panel Contains:** NUMBER PANEL SUFFIX COMMUNITY NEZ PERCE TRIBE CLEARWATER 160056 160046 COUNTY UNINCORPORATED AREAS

MAP NUMBER 16035C1068D EFFECTIVE DATE Prelim Issue Date: 07/19/2024

1068

1068

D

D