

46° 30'0.02" N, 116° 22'30.05" W

46° 30'0.02" N, 116° 20'37.55" W

USGS, USDA

FLOOD HAZARD INFORMATION

NOTES TO USERS

116°22'0"W

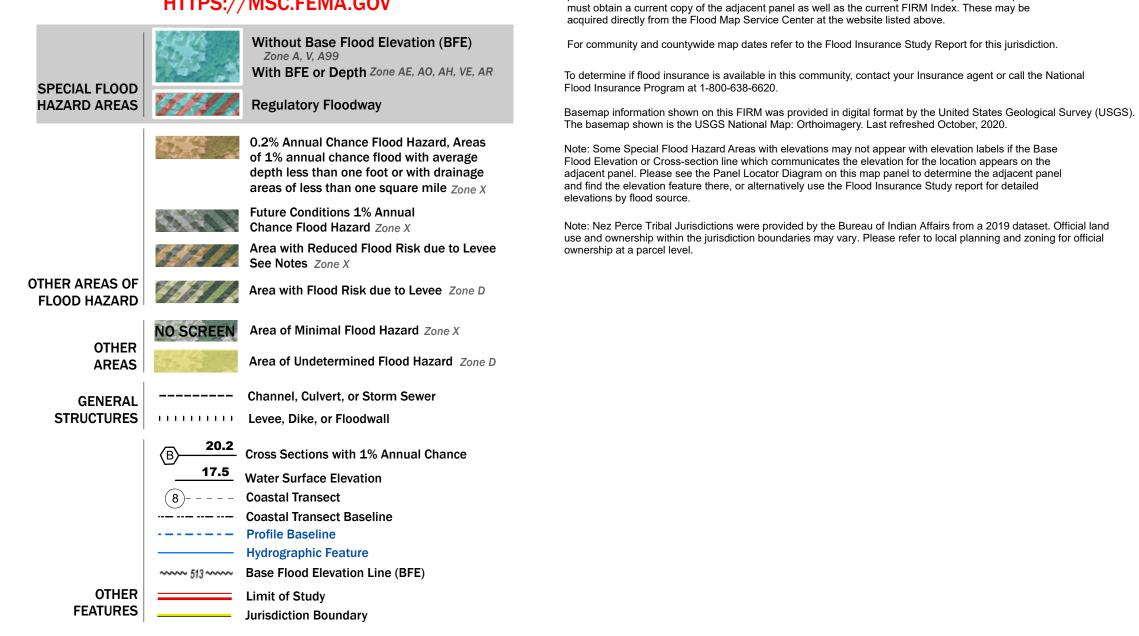
For information and questions about this Flood Insurance Rate Map (FIRM), available effective flood hazard

Service Center website at https://msc.fema.gov. Available products may include previously issued Letters of Map Change, a Flood Insurance Study Report, and/or digital versions of this map. Many of these

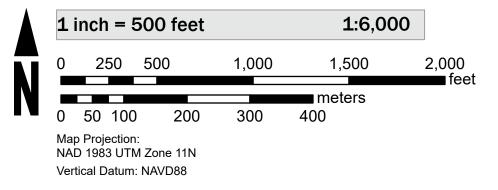
products can be downloaded from the website. Communities annexing land on adjacent FIRM panels

information for your community, or the National Flood Insurance Program (NFIP) in general, please call the FEMA Mapping and Insurance eXchange at 1-877-FEMA-MAP (1-877-336-2627) or visit the FEMA Flood Map

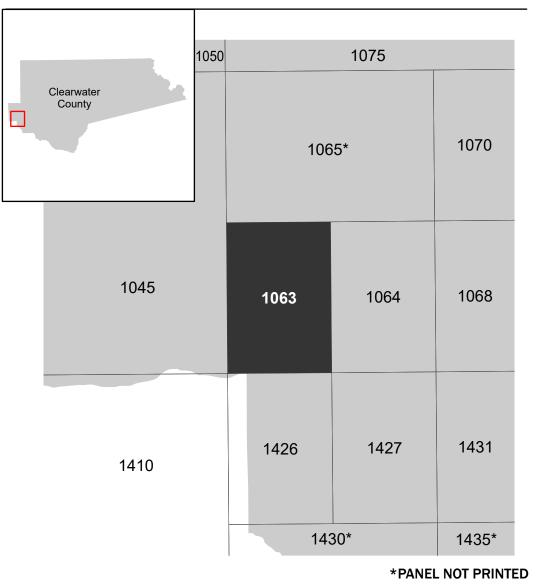
SEE FIS REPORT FOR DETAILED LEGEND AND INDEX MAP FOR FIRM PANEL LAYOUT THE INFORMATION DEPICTED ON THIS MAP AND SUPPORTING DOCUMENTATION ARE ALSO AVAILABLE IN DIGITAL FORMAT AT HTTPS://MSC.FEMA.GOV



SCALE



PANEL LOCATOR



NATIONAL FLOOD INSURANCE PROGRAM FLOOD INSURANCE RATE MAP **CLEARWATER COUNTY** IDAHO AND INCORPORATED AREAS



Panel Contains:

National Flood Insurance Program

FEMA

COMMUNITY NEZ PERCE TRIBE CLEARWATER COUNTY UNINCORPORATED AREAS

NUMBER PANEL SUFFIX 160056 1063 D 1063 160046 D

MAP NUMBER 16035C1063D EFFECTIVE DATE Prelim Issue Date: 07/19/2024