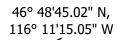


46° 48'45.02" N, 116° 15'0.05" W

116°14'0"W



116°12'0"W

#### USGS, USDA

### **FLOOD HAZARD INFORMATION**

# **NOTES TO USERS**

116°14'0"W

For information and questions about this Flood Insurance Rate Map (FIRM), available effective flood hazard

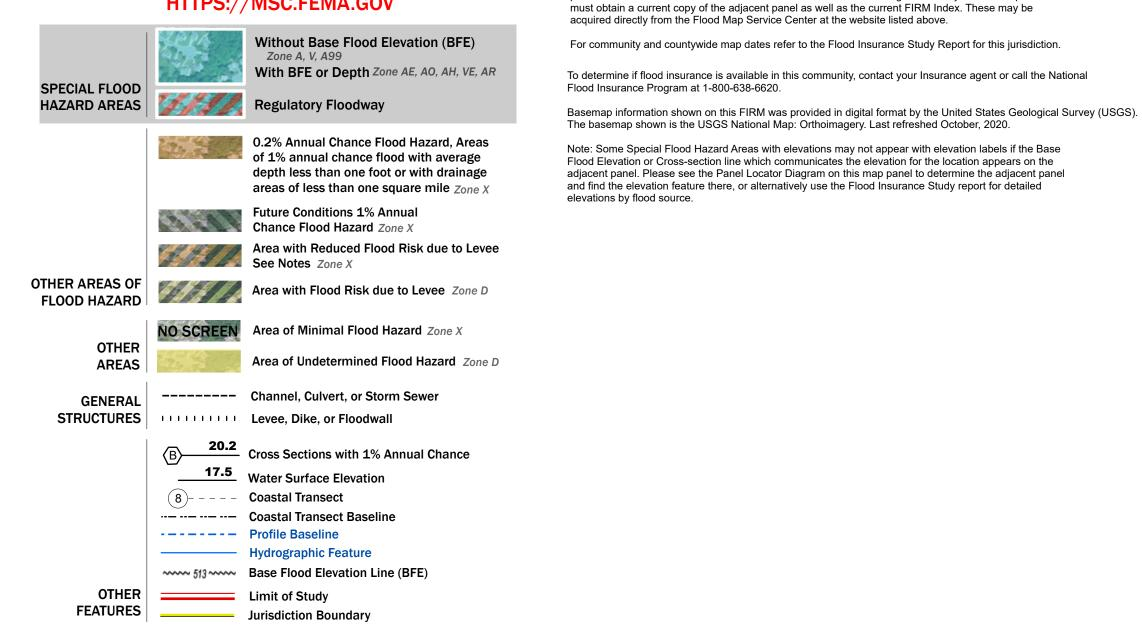
Service Center website at https://msc.fema.gov. Available products may include previously issued Letters

of Map Change, a Flood Insurance Study Report, and/or digital versions of this map. Many of these

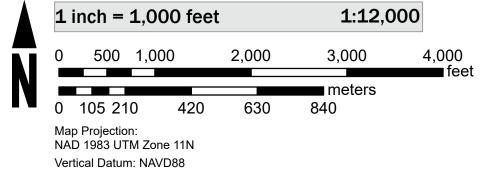
products can be downloaded from the website. Communities annexing land on adjacent FIRM panels

information for your community, or the National Flood Insurance Program (NFIP) in general, please call the FEMA Mapping and Insurance eXchange at 1-877-FEMA-MAP (1-877-336-2627) or visit the FEMA Flood Map

SEE FIS REPORT FOR DETAILED LEGEND AND INDEX MAP FOR FIRM PANEL LAYOUT THE INFORMATION DEPICTED ON THIS MAP AND SUPPORTING DOCUMENTATION ARE ALSO AVAILABLE IN DIGITAL FORMAT AT HTTPS://MSC.FEMA.GOV



# SCALE



116°12'0"W

#### PANEL LOCATOR



## NATIONAL FLOOD INSURANCE PROGRAM National Flood Insurance Program FLOOD INSURANCE RATE MAP **CLEARWATER COUNTY** IDAHO AND INCORPORATED AREAS **Panel Contains:** COMMUNITY CLEARWATER COUNTY UNINCORPORATED AREAS CITY OF ELK RIVER

**FEMA** 

Contraction of the second

NUMBER PANEL SUFFIX 160046 0340 D

0340 D

MAP NUMBER 16035C0340D **EFFECTIVE DATE** Prelim Issue Date: 07/19/2024

