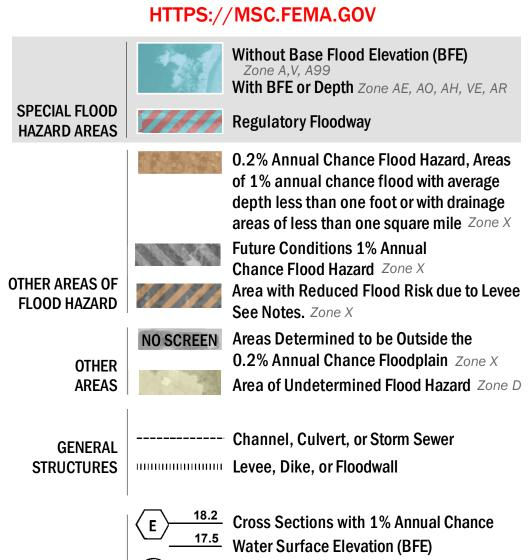


FLOOD HAZARD INFORMATION

SEE FIS REPORT FOR DETAILED LEGEND AND INDEX MAP FOR FIRM PANEL LAYOUT THE INFORMATION DEPICTED ON THIS MAP AND SUPPORTING DOCUMENTATION ARE ALSO AVAILABLE IN DIGITAL FORMAT AT



Coastal Transect

---- Profile Baseline

Coastal Transect Baseline

- Hydrographic Feature

Jurisdiction Boundary

Base Flood Elevation Line (BFE)

Limit of Study

OTHER

FEATURES

NOTES TO USERS

For information and questions about this Flood Insurance Rate Map (FIRM), available products associated with this FIRM, including historic versions, the current map date for each FIRM panel, how to order products, or the National Flood Insurance Program (NFIP) in general, please call the FEMA Map Information eXchange at 1-877-FEMA-MAP (1-877-336-2627) or visit the FEMA Flood Map Service Center website at https://msc.fema.gov. Available products may include previously issued Letters of Map Change, a Flood Insurance Study Report, and/or digital versions of this map.

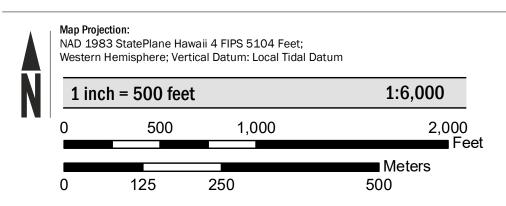
Many of these products can be ordered or obtained directly from the website. Communities annexing land on adjacent FIRM panels must obtain a current copy of the adjacent panel as well as the current FIRM Index. These may be ordered directly from the Flood Map Service Center at the number listed

For community and countywide map dates refer to the Flood Insurance Study Report for this jurisdiction. To determine if flood insurance is available in this community, contact your Insurance agent or call the National Flood Insurance Program at 1-800-638-6620.

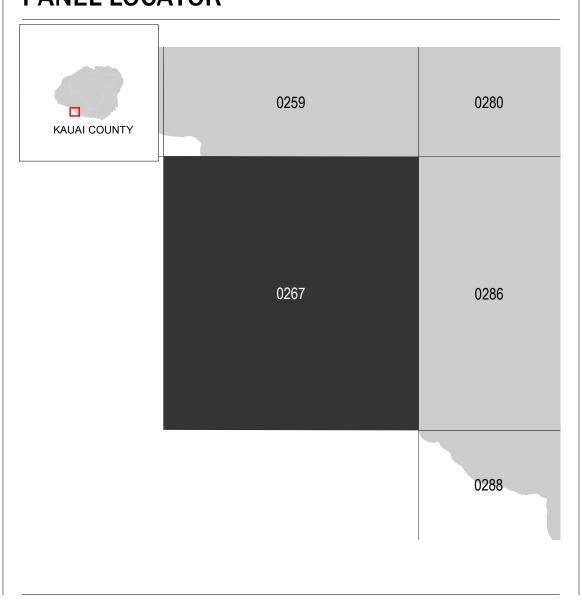
Base map information shown on this FIRM was derived from U.S. Census Bureau TIGER files and United States Geological Survey data dated 2018. Digital data was also provided by the United States Department of Agriculture-Natural Resources Conservation Service (USDA-NRCS). This information was derived from digital

orthophotography at a 30-50 centimeter resolution from photography dated 2016.

SCALE



PANEL LOCATOR



National Flood Insurance Program PANEL 267 of 500Panel Contains: COMMUNITY KAUAI COUNTY

S ZONE X

NATIONAL FLOOD INSURANCE PROGRAM

KAUAI COUNTY, HAWAII

FLOOD INSURANCE RATE MAP



NUMBER PANEL SUFFIX 150002 0267

PRELIMINARY MAY 24, 2019

> **VERSION NUMBER** 2.4.3.4 **MAP NUMBER** 1500020267F **MAP REVISED**