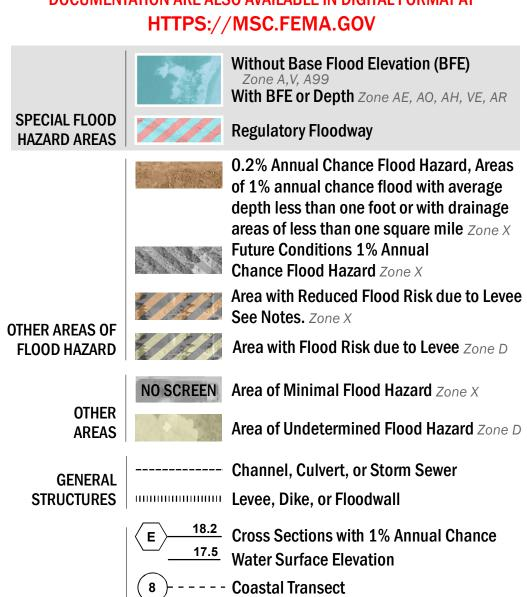


## FLOOD HAZARD INFORMATION

SEE FIS REPORT FOR DETAILED LEGEND AND INDEX MAP FOR FIRM PANEL LAYOUT THE INFORMATION DEPICTED ON THIS MAP AND SUPPORTING **DOCUMENTATION ARE ALSO AVAILABLE IN DIGITAL FORMAT AT** 



----- Coastal Transect Baseline

— Profile Baseline

- Hydrographic Feature

**Jurisdiction Boundary** 

**Base Flood Elevation Line (BFE)** 

Limit of Study

OTHER

**FEATURES** 

## **NOTES TO USERS**

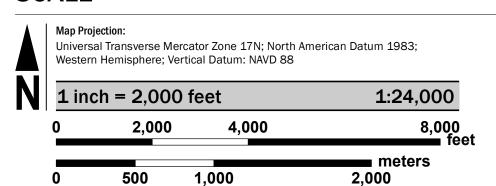
For information and questions about this Flood Insurance Rate Map (FIRM), available products associated with this FIRM, including historic versions, the current map date for each FIRM panel, how to order products, or the National Flood Insurance Program (NFIP) in general, please call the FEMA Map Information eXchange at 1-877-FEMA-MAP (1-877-336-2627) or visit the FEMA Flood Map Service Center website at https://msc.fema.gov. Available products may include previously issued Letters of Map Change, a Flood Insurance Study Report, and/or digital versions of this map. Many of these products can be ordered or obtained directly from the website.

Communities annexing land on adjacent FIRM panels must obtain a current copy of the adjacent panel as well as

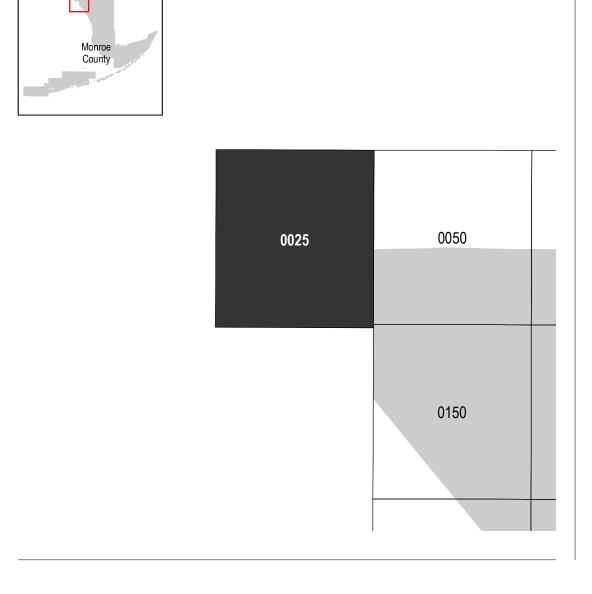
the current FIRM Index. These may be ordered directly from the Flood Map Service Center at the number listed For community and countywide map dates refer to the Flood Insurance Study Report for this jurisdiction.

To determine if flood insurance is available in this community, contact your Insurance agent or call the National Flood Insurance Program at 1-800-638-6620.

Base map information shown on this FIRM was provided by the City of Key West, dated 2019; the Federal Emergency Management Agency, dated 2005; the Florida Department of Transportation, dated 2019; the U.S. Census Bureau, dated 2018; and the U.S. Department of Agriculture, dated 2018.



## PANEL LOCATOR



## NATIONAL FLOOD INSURANCE PROGRAM

FLOOD INSURANCE RATE MAP MONROE COUNTY, **FLORIDA** 

and Incorporated Areas PANEL 25 OF 1585

**Panel Contains:** COMMUNITY

National Flood Insurance Program

FEMA

NUMBER PANEL SUFFIX MONROE COUNTY 125129 0025



**VERSION NUMBER** 2.6.3.5 **MAP NUMBER** 12087C0025L MAP REVISED