

<sup>1</sup>ZONE AE (EL 7.1) (EL 7) ZONE AE (EL 7.1)

(EL 7.1)

(EL 6.8)

(EL 6.8) (EL 6.8)

(EL 7) 95

## FLOOD HAZARD INFORMATION

#### SEE FIS REPORT FOR DETAILED LEGEND AND INDEX MAP FOR FIRM PANEL LAYOUT THE INFORMATION DEPICTED ON THIS MAP AND SUPPORTING DOCUMENTATION ARE ALSO AVAILABLE IN DIGITAL FORMAT AT HTTPS://MSC.FEMA.GOV

			Com
SPECIAL FLOOD		Without Base Flood Elevation (BFE) Zone A,V, A99 With BFE or Depth Zone AE, AO, AH, VE, AR	the abov For To d
HAZARD AREAS		Regulatory Floodway	Floo
		0.2% Annual Chance Flood Hazard, Areas of 1% annual chance flood with average depth less than one foot or with drainage areas of less than one square mile <i>Zone X</i> Future Conditions 1% Annual Chance Flood Hazard <i>Zone X</i>	Bas 2011 date
		Area with Reduced Flood Risk due to Levee	
OTHER AREAS OF FLOOD HAZARD		See Notes. <i>Zone X</i> Area with Flood Risk due to Levee <i>Zone D</i>	
	NO SCREEN	Area of Minimal Flood Hazard Zone X	
OTHER AREAS		Area of Undetermined Flood Hazard Zone D	
GENERAL		Channel, Culvert, or Storm Sewer	
STRUCTURES		Levee, Dike, or Floodwall	
	E 18.2 17.5	Cross Sections with 1% Annual Chance Water Surface Elevation	
	8	Coastal Transect	
		Coastal Transect Baseline	

-- Profile Baseline

Limit of Study

Hydrographic Feature

Jurisdiction Boundary

**Base Flood Elevation Line (BFE)** 

\_\_\_\_\_

OTHER

FEATURES

# **NOTES TO USERS**

For information and questions about this Flood Insurance Rate Map (FIRM), available products associated with this FIRM, including historic versions, the current map date for each FIRM panel, how to order products, or the National Flood Insurance Program (NFIP) in general, please call the FEMA Mapping and Insurance eXchange at 1-877-FEMA-MAP (1-877-336-2627) or visit the FEMA Flood Map Service Center website at https://msc.fema.gov. Available products may include previously issued Letters of Map Change, a Flood Insurance State Product and the previously issued Letters of Map Change, a Flood Insurance Study Report, and/or digital versions of this map. Many of these products can be ordered or obtained directly from the website.

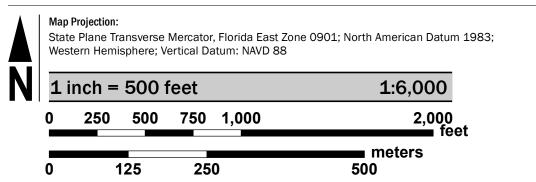
mmunities annexing land on adjacent FIRM panels must obtain a current copy of the adjacent panel as well as e current FIRM Index. These may be ordered directly from the Flood Map Service Center at the number listed ove.

community and countywide map dates refer to the Flood Insurance Study Report for this jurisdiction.

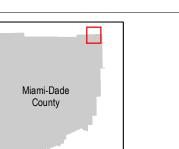
determine if flood insurance is available in this community, contact your Insurance agent or call the National ood Insurance Program at 1-800-638-6620.

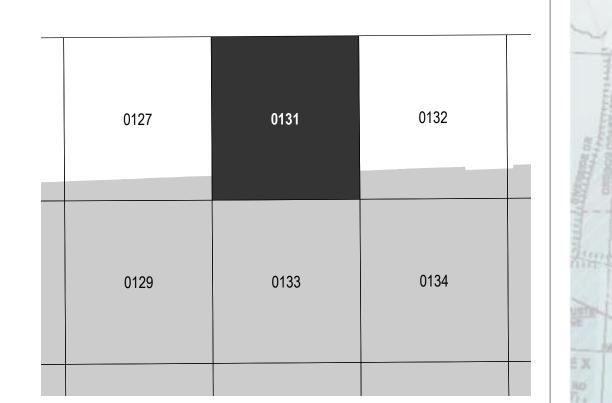
Base map information shown on this FIRM was provided in digital format by Miami-Dade County, dated 2001, 018 and 2019; the South Florida Water Management District, dated 2003; the U.S. Army Corps of Engineers, lated 2020; and the U.S. Department of Agriculture, dated 2020.

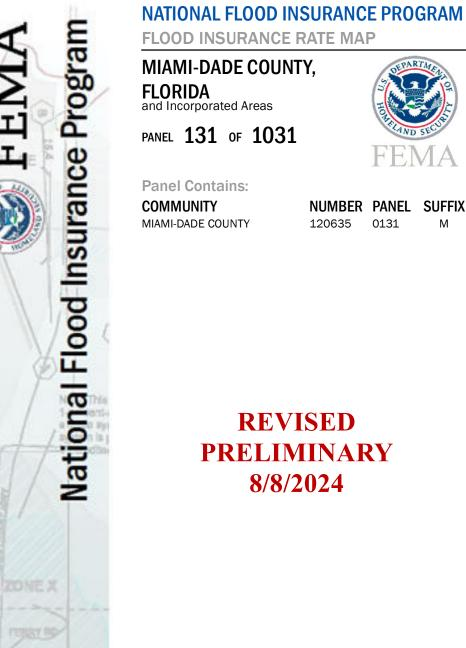
## SCALE



## PANEL LOCATOR







**FEMA** 

FEMA NUMBER PANEL SUFFIX 120635 0131 Μ

REVISED PRELIMINARY 8/8/2024

> **VERSION NUMBER** 2.6.3.5 MAP NUMBER 12086C0131M MAP REVISED