

(EL 6.6)

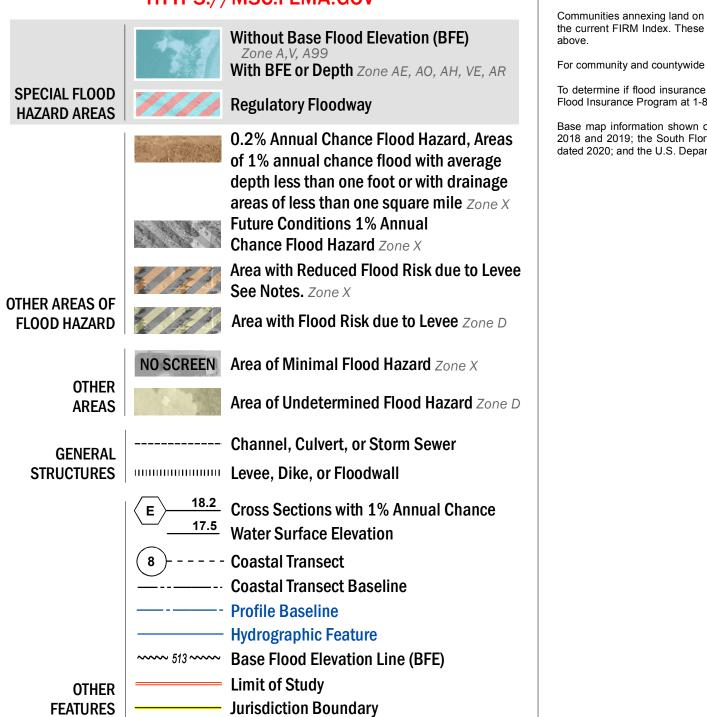
NOTES TO USERS

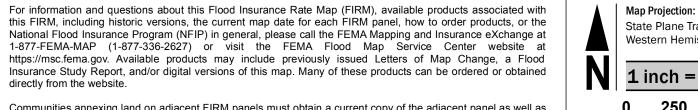
directly from the website.

## **FLOOD HAZARD INFORMATION**

FEATURES

### SEE FIS REPORT FOR DETAILED LEGEND AND INDEX MAP FOR FIRM PANEL LAYOUT THE INFORMATION DEPICTED ON THIS MAP AND SUPPORTING DOCUMENTATION ARE ALSO AVAILABLE IN DIGITAL FORMAT AT HTTPS://MSC.FEMA.GOV





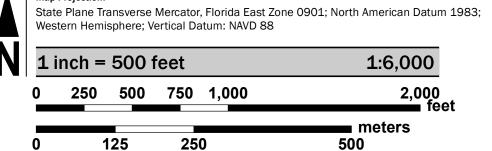
Communities annexing land on adjacent FIRM panels must obtain a current copy of the adjacent panel as well as the current FIRM Index. These may be ordered directly from the Flood Map Service Center at the number listed

For community and countywide map dates refer to the Flood Insurance Study Report for this jurisdiction.

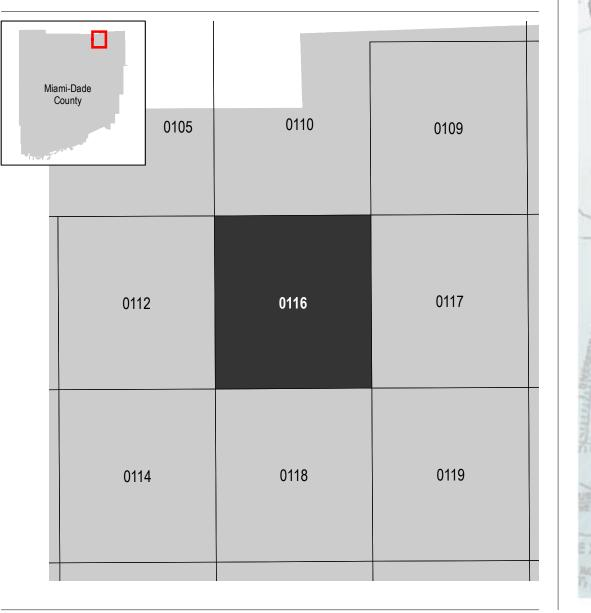
To determine if flood insurance is available in this community, contact your Insurance agent or call the National Flood Insurance Program at 1-800-638-6620.

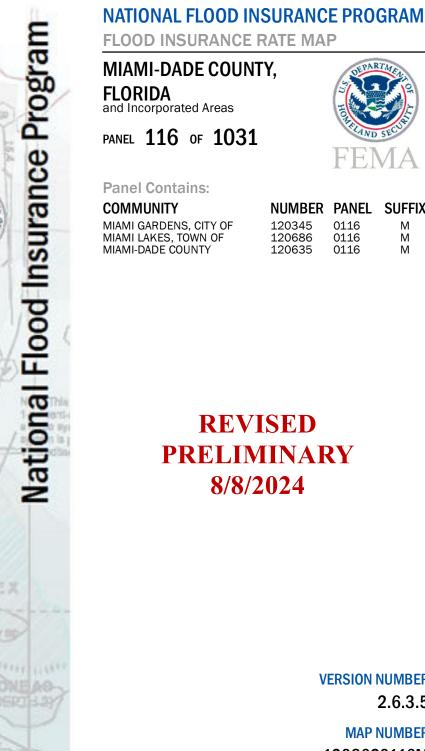
Base map information shown on this FIRM was provided in digital format by Miami-Dade County, dated 2001, 2018 and 2019; the South Florida Water Management District, dated 2003; the U.S. Army Corps of Engineers, dated 2020; and the U.S. Department of Agriculture, dated 2020.

# SCALE



## PANEL LOCATOR





FEMA

6

NUMBER PANEL SUFFIX 0116 0116 0116

Μ

М

M

REVISED **PRELIMINARY** 8/8/2024

120345

120686 120635

**VERSION NUMBER** 2.6.3.5 MAP NUMBER 12086C0116M MAP REVISED