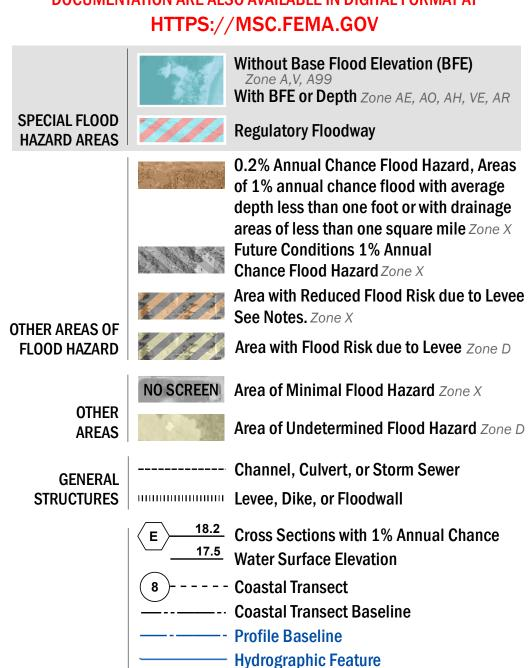


SEE FIS REPORT FOR DETAILED LEGEND AND INDEX MAP FOR FIRM PANEL LAYOUT THE INFORMATION DEPICTED ON THIS MAP AND SUPPORTING DOCUMENTATION ARE ALSO AVAILABLE IN DIGITAL FORMAT AT



Base Flood Elevation Line (BFE)

Jurisdiction Boundary

Limit of Study

OTHER

FEATURES

For information and questions about this Flood Insurance Rate Map (FIRM), available products associated with this FIRM, including historic versions, the current map date for each FIRM panel, how to order products, or the National Flood Insurance Program (NFIP) in general, please call the FEMA Mapping and Insurance eXchange at 1-877-FEMA-MAP (1-877-336-2627) or visit the FEMA Flood Map Service Center website at https://msc.fema.gov. Available products may include previously issued Letters of Map Change, a Flood Insurance State of the website at https://msc.fema.gov. Available products may include previously issued Letters of Map Change, a Flood Insurance State of the website at https://msc.fema.gov.available.gov.availa

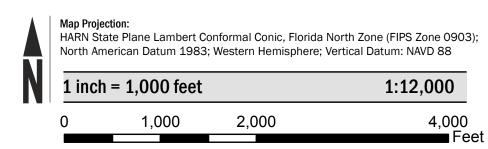
Communities annexing land on adjacent FIRM panels must obtain a current copy of the adjacent panel as well as the current FIRM Index. These may be ordered directly from the Flood Map Service Center at the number

obtained directly from the website.

For community and countywide map dates refer to the Flood Insurance Study report for this jurisdiction.

To determine if flood insurance is available in this community, contact your Insurance agent or call the National Flood Insurance Program at 1-800-638-6620.

Base map information shown on this FIRM was provided in digital format by the Florida Department of Transportation, Survey and Mapping Office. This information was derived from digital orthoimagery dated 2019



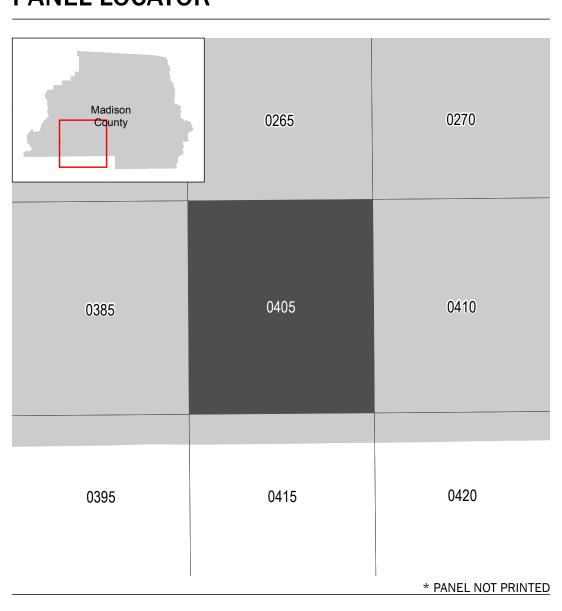
500

Meters

1,000

PANEL LOCATOR

250



NATIONAL FLOOD INSURANCE PROGRAM FLOOD INSURANCE RATE MAP

MADISON COUNTY, FL and Incorporated Areas

PANEL 405 OF 488



Panel Contains:

National Flood Insurance Program

COMMUNITY MADISON COUNTY

PANEL SUFFIX NUMBER 120149 0405

PRELIMINARY

3/29/2023

VERSION NUMBER 2.6.5.6 **MAP NUMBER** 12079C0405D **MAP REVISED**