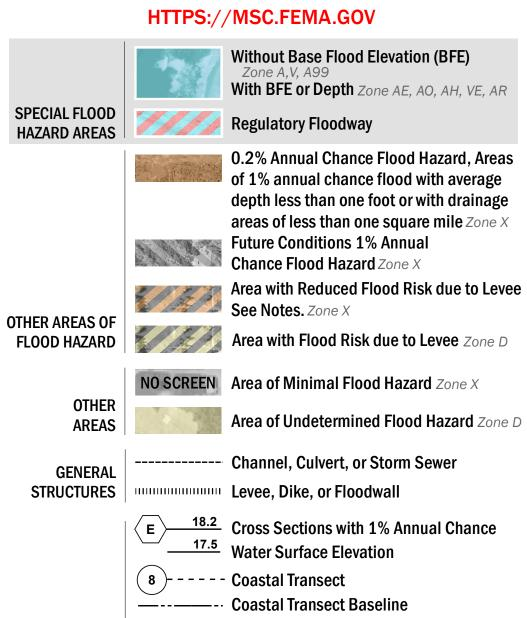


SEE FIS REPORT FOR DETAILED LEGEND AND INDEX MAP FOR FIRM PANEL LAYOUT THE INFORMATION DEPICTED ON THIS MAP AND SUPPORTING DOCUMENTATION ARE ALSO AVAILABLE IN DIGITAL FORMAT AT



— Profile Baseline

Limit of Study

OTHER

FEATURES

Hydrographic Feature

Jurisdiction Boundary

Base Flood Elevation Line (BFE)

For information and questions about this Flood Insurance Rate Map (FIRM), available products associated with this FIRM, including historic versions, the current map date for each FIRM panel, how to order products, or the National Flood Insurance Program (NFIP) in general, please call the FEMA Mapping and Insurance eXchange at 1-877-FEMA-MAP (1-877-336-2627) or visit the FEMA Flood Map Service Center website at https://msc.fema.gov. Available products may include previously issued Letters of Map Change, a Flood Insurance Study Report, and/or digital versions of this map. Many of these products can be ordered or obtained directly from the website.

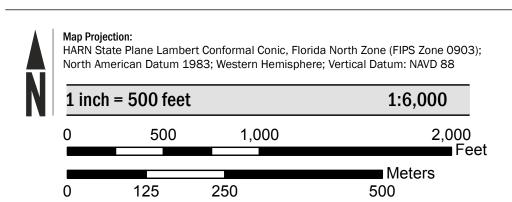
Communities annexing land on adjacent FIRM panels must obtain a current copy of the adjacent panel as well as the current FIRM Index. These may be ordered directly from the Flood Map Service Center at the number

For community and countywide map dates refer to the Flood Insurance Study report for this jurisdiction.

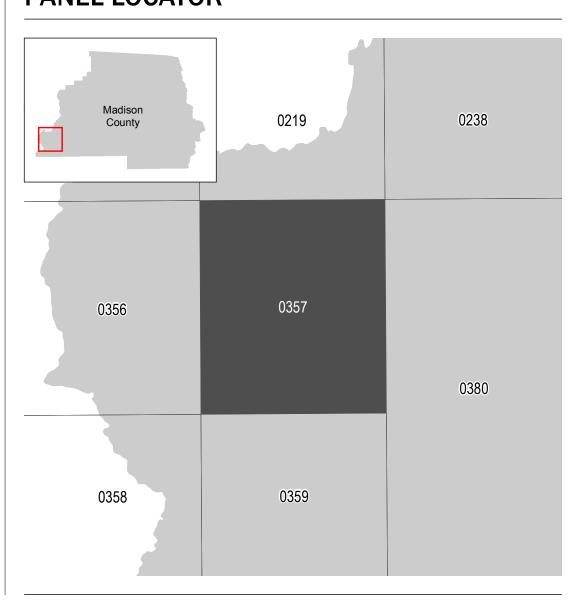
obtained directly from the website.

To determine if flood insurance is available in this community, contact your Insurance agent or call the National Flood Insurance Program at 1-800-638-6620.

Base map information shown on this FIRM was provided in digital format by the Florida Department of Transportation, Survey and Mapping Office. This information was derived from digital orthoimagery dated 2019 at a scale of 1:24,000.



PANEL LOCATOR



National Flood Insurance Program NATIONAL FLOOD INSURANCE PROGRAM FLOOD INSURANCE RATE MAP MADISON COUNTY, FL and Incorporated Areas

PANEL 357 OF 488



Panel Contains:

COMMUNITY MADISON COUNTY

NUMBER PANEL SUFFIX 120149 0357

PRELIMINARY 3/29/2023

> **VERSION NUMBER** 2.6.5.6 **MAP NUMBER** 12079C0357D MAP REVISED