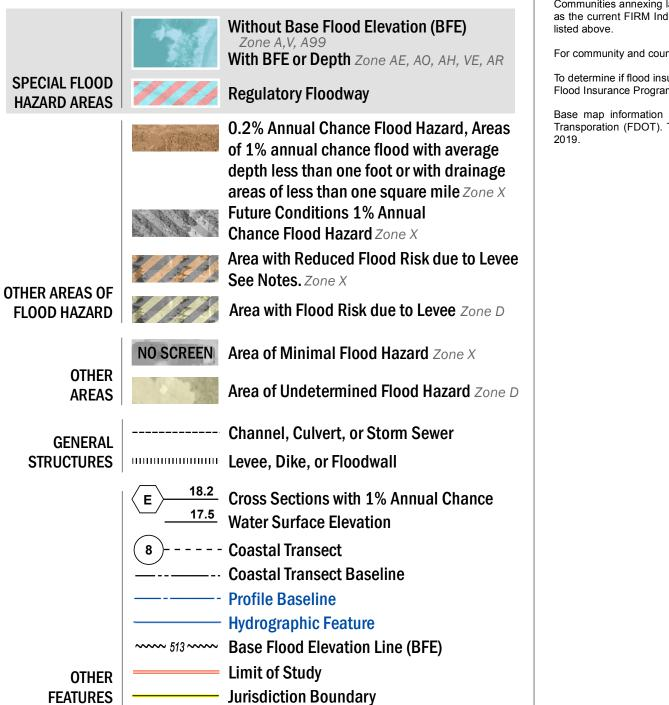


FLOOD HAZARD INFORMATION

SEE FIS REPORT FOR DETAILED LEGEND AND INDEX MAP FOR FIRM PANEL LAYOUT THE INFORMATION DEPICTED ON THIS MAP AND SUPPORTING DOCUMENTATION ARE ALSO AVAILABLE IN DIGITAL FORMAT AT HTTPS://MSC.FEMA.GOV



NOTES TO USERS

For information and questions about this Flood Insurance Rate Map (FIRM), available products associated with this FIRM, including historic versions, the current map date for each FIRM panel, how to order products, or the National Flood Insurance Program (NFIP) in general, please call the FEMA Mapping and Insurance eXchange at 1-877-FEMA-MAP (1-877-336-2627) or visit the FEMA Flood Map Service Center website at https://msc.fema.gov. Available products may include previously issued Letters of Map Change, a Flood Insurance Study Report, and/or digital versions of this map. Many of these products can be ordered or obtained directly from the website.

Communities annexing land on adjacent FIRM panels must obtain a current copy of the adjacent panel as well as the current FIRM Index. These may be ordered directly from the Flood Map Service Center at the number

For community and countywide map dates refer to the Flood Insurance Study report for this jurisdiction.

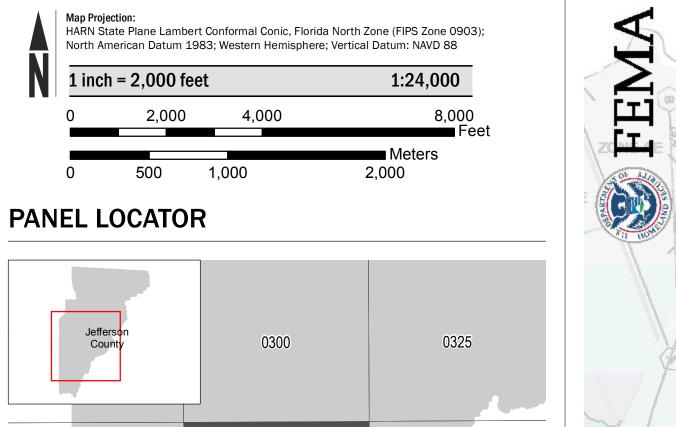
To determine if flood insurance is available in this community, contact your Insurance agent or call the National Flood Insurance Program at 1-800-638-6620.

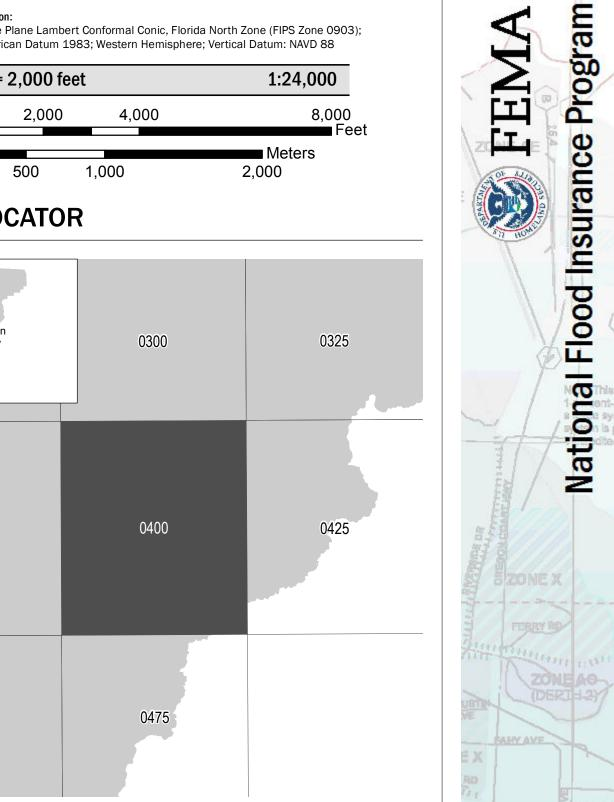
Base map information shown on this FIRM was provided in digital format by the Florida Department of Transporation (FDOT). This information was derived from digital orthoimagery at a 0.5-foot resolution dated

SCALE

0375

0450





FLOOD INSURANCE RATE MAP **JEFFERSON COUNTY, FLORIDA** and Incorporated Areas PANEL 400 OF 525 Panel Contains: COMMUNITY PANEL SUFFIX NUMBER JEFFERSON COUNTY 120331 0400 **PRELIMINARY** 3/29/2023

NATIONAL FLOOD INSURANCE PROGRAM

VERSION NUMBER 2.6.5.6

D

MAP NUMBER 12065C0400D

MAP REVISED