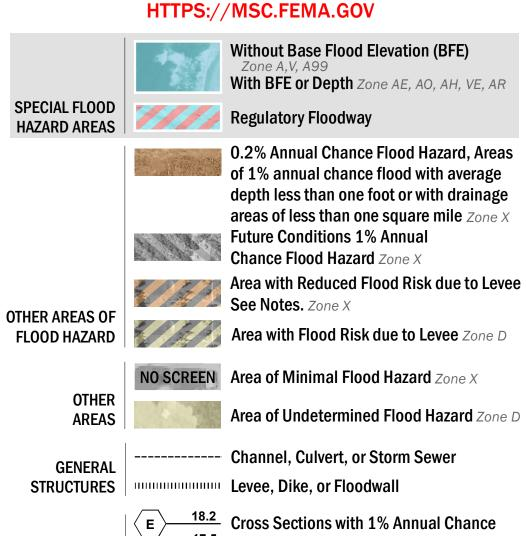


FLOOD HAZARD INFORMATION

SEE FIS REPORT FOR DETAILED LEGEND AND INDEX MAP FOR FIRM PANEL LAYOUT THE INFORMATION DEPICTED ON THIS MAP AND SUPPORTING DOCUMENTATION ARE ALSO AVAILABLE IN DIGITAL FORMAT AT



17.5 Water Surface Elevation

- Hydrographic Feature

Jurisdiction Boundary

Base Flood Elevation Line (BFE)

Limit of Study

— -- Coastal Transect Baseline

— - Profile Baseline

(8) ---- Coastal Transect

OTHER

FEATURES

For information and questions about this Flood Insurance Rate Map (FIRM), available products associated with this FIRM, including historic versions, the current map date for each FIRM panel, how to order products, or the National Flood Insurance Program (NFIP) in general, please call the FEMA Map Information eXchange at 1-877-FEMA-MAP (1-877-336-2627) or visit the FEMA Flood Map Service Center website at https://msc.fema.gov. Available products may include previously issued Letters of Map Change, a Flood Insurance Study Report, and/or digital versions of this map. Many of these products can be ordered or obtained directly from the website.

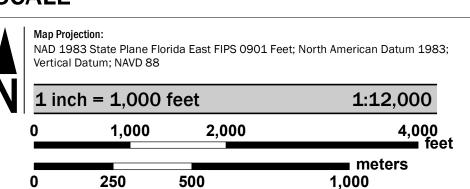
Communities annexing land on adjacent FIRM panels must obtain a current copy of the adjacent panel as well as the current FIRM Index. These may be ordered directly from the Flood Map Service Center at the number listed

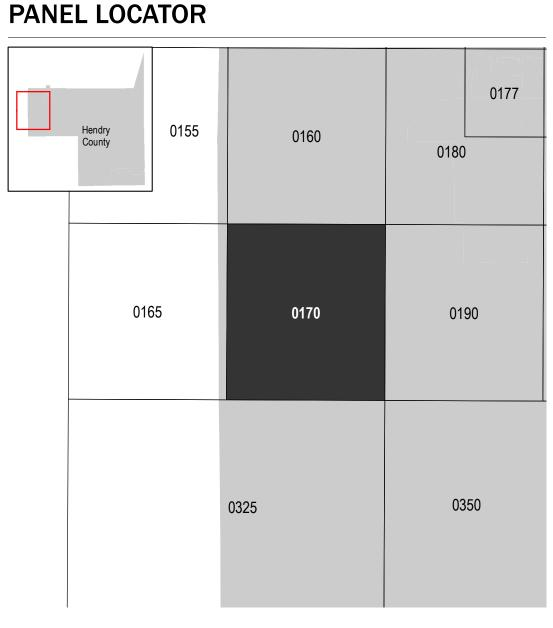
For community and countywide map dates refer to the Flood Insurance Study Report for this jurisdiction. To determine if flood insurance is available in this community, contact your Insurance agent or call the National

Flood Insurance Program at 1-800-638-6620.

Base map information shown on this FIRM was provided in digital format by the South Florida Water Management District, United States Census Bureau, United States Department of Transportation Bureau of Transportation Statistics, Florida Resources and Environmental Analysis Center, and the Seminole Tribe of Florida. Ortho imagery was originally produced by the Hendry County GIS Department in 2017 and has a 6 - inch ground sample distance.

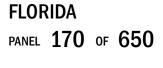
SCALE





NATIONAL FLOOD INSURANCE PROGRAM

FLOOD INSURANCE RATE MAP **HENDRY COUNTY, FLORIDA**





Panel Contains: COMMUNITY HENDRY COUNTY

National Flood Insurance Program

FEMA

NUMBER PANEL SUFFIX 120107 0170

PRELIMINARY 6/27/2019

> **VERSION NUMBER** 2.5.3.0 **MAP NUMBER** 12051C0170E MAP REVISED