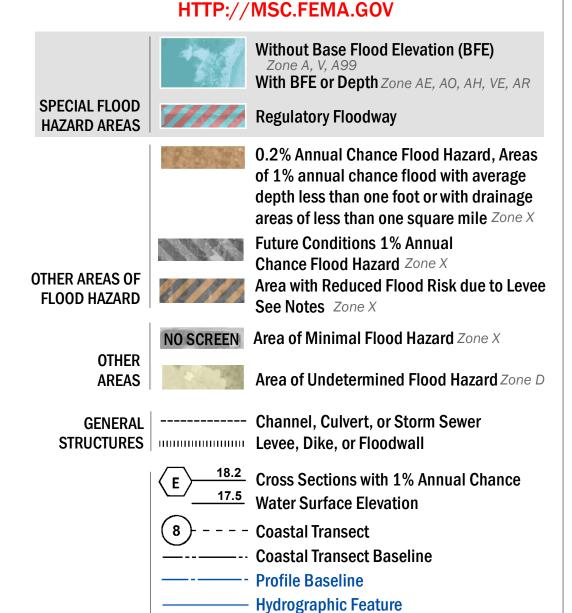


SEE FIS REPORT FOR DETAILED LEGEND AND INDEX MAP FOR FIRM PANEL LAYOUT THE INFORMATION DEPICTED ON THIS MAP AND SUPPORTING **DOCUMENTATION ARE ALSO AVAILABLE IN DIGITAL FORMAT AT** 



----- 513 ---- Base Flood Elevation Line (BFE)

**Jurisdiction Boundary** 

Limit of Study

**OTHER** 

**FEATURES** 

For information and questions about this Flood Insurance Rate Map (FIRM), available products associated with this FIRM, including historic versions, the current map date for each FIRM panel, how to order products, or the National Flood Insurance Program (NFIP) in general, please call the FEMA Map Information eXchange at 1-877-FEMA-MAP (1-877-336-2627) or visit the FEMA Flood Map Service Center website at http://msc.fema.gov. Available products may include previously issued Letters of Map Change, a Flood Insurance Study Report, and/or digital versions of this map. Many of these products can be ordered or obtained directly from the website.

the current FIRM Index. These may be ordered directly from the Flood Map Service Center at the number listed

Communities annexing land on adjacent FIRM panels must obtain a current copy of the adjacent panel as well as

For community and countywide map dates refer to the Flood Insurance Study report for this jurisdiction. To determine if flood insurance is available in this community, contact your Insurance agent or call the National

Base map information shown on this FIRM was provided in digital format by the Florida Department of Transportation (FDOT). This information was derived from digital orthoimagery at a 0.5-foot resolution dated

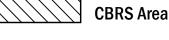
LIMIT OF MODERATE WAVE ACTION: Zone AE has been divided by a Limit of Moderate Wave Action (LiMWA). The LiMWA represents the approximate landward limit of the 1.5-foot breaking wave. The effects of wave hazards between Zone VE and the LiMWA (or between the shoreline and the LiMWA for areas where Zone VE is not

identified) will be similar to, but less severe than, those in Zone VE.

Limit of Moderate Wave Action (LiMWA)

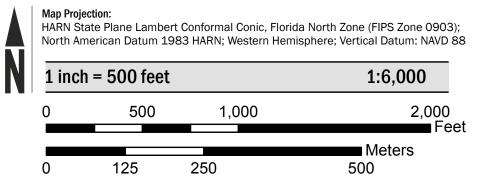
## COASTAL BARRIER RESOURCES SYSTEM (CBRS)

This map includes approximate boundaries of the CBRS for informational purposes only. Flood insurance is not available within CBRS areas for structures that are newly built or substantially improved on or after the date(s) indicated on the map. For more information see http://www.fws.gov/cbra/, the FIS Report, or call the U.S. Fish and Wildlife Service Customer Service Center at 1-800-344-WILD.

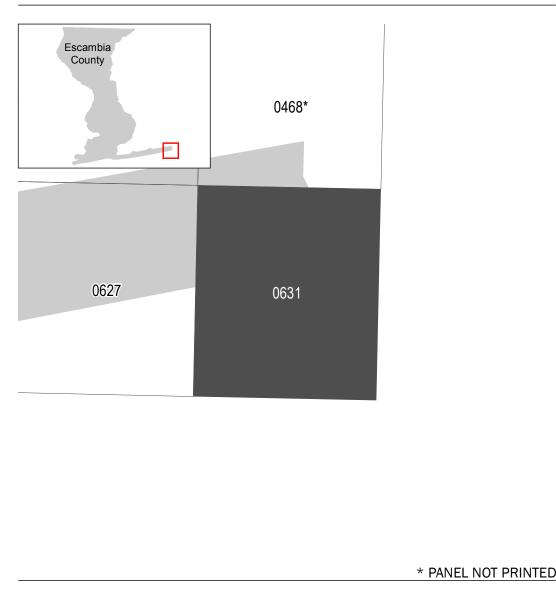


Flood Insurance Program at 1-800-638-6620.

**Otherwise Protected Area** 

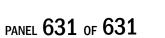


## **PANEL LOCATOR**



## NATIONAL FLOOD INSURANCE PROGRAM FLOOD INSURANCE RATE MAP

**ESCAMBIA COUNTY, FLORIDA** and Incorporated Areas





Panel Contains: COMMUNITY **ESCAMBIA COUNTY** 

Flood Insurance Program

National

NUMBER 120080

PANEL SUFFIX

0631

**PRELIMINARY JANUARY 27, 2017** 

> **VERSION NUMBER** 1.3.1.2 **MAP NUMBER** 12033C0631J **MAP REVISED**