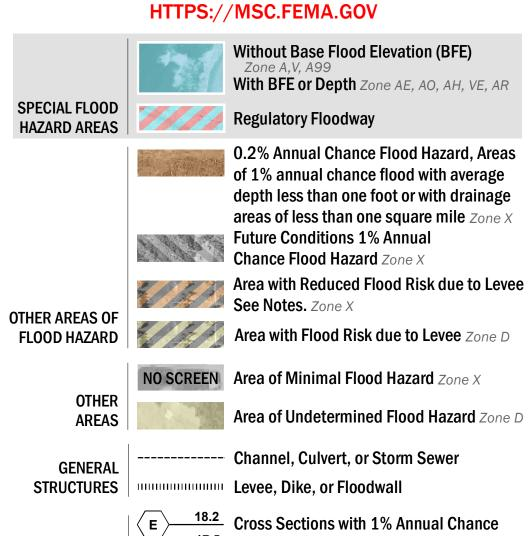


SEE FIS REPORT FOR DETAILED LEGEND AND INDEX MAP FOR FIRM PANEL LAYOUT THE INFORMATION DEPICTED ON THIS MAP AND SUPPORTING DOCUMENTATION ARE ALSO AVAILABLE IN DIGITAL FORMAT AT



17.5 Water Surface Elevation

- Hydrographic Feature

Jurisdiction Boundary

Base Flood Elevation Line (BFE)

Limit of Study

—--- Coastal Transect Baseline

—- Profile Baseline

8 ---- Coastal Transect

OTHER

FEATURES

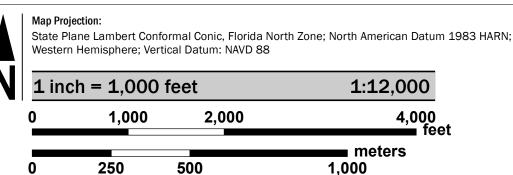
For information and questions about this Flood Insurance Rate Map (FIRM), available products associated with this FIRM, including historic versions, the current map date for each FIRM panel, how to order products, or the National Flood Insurance Program (NFIP) in general, please call the FEMA Map Information eXchange at 1-877-FEMA-MAP (1-877-336-2627) or visit the FEMA Flood Map Service Center website at https://msc.fema.gov. Available products may include previously issued Letters of Map Change, a Flood Insurance Study Report, and/or digital versions of this map. Maps of these products can be applied or obtained directly from the website. digital versions of this map. Many of these products can be ordered or obtained directly from the website.

Communities annexing land on adjacent FIRM panels must obtain a current copy of the adjacent panel as well as

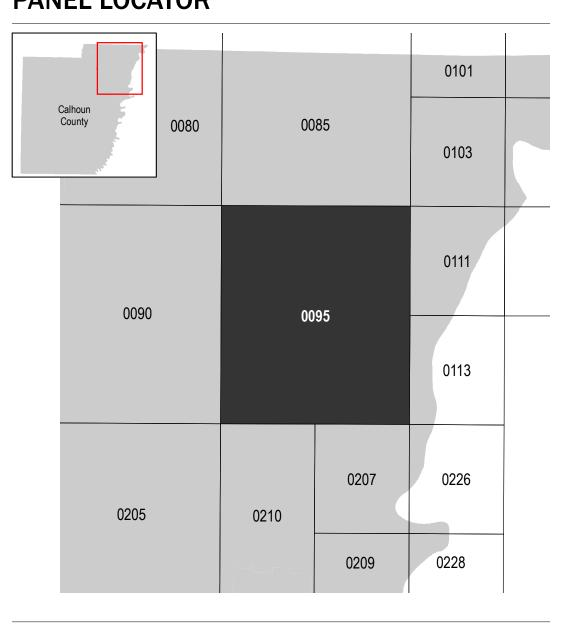
the current FIRM Index. These may be ordered directly from the Flood Map Service Center at the number listed For community and countywide map dates refer to the Flood Insurance Study Report for this jurisdiction.

To determine if flood insurance is available in this community, contact your Insurance agent or call the National Flood Insurance Program at 1-800-638-6620.

Base map information shown on the FIRM was provided in digital format by the United States Geological Survey, Calhoun County Emergency Management, the United States Census Bureau, and the Florida Geographic Data Library. Imagery shown on this FIRM was provided by the Florida Department of Transportation. It was derived from digital orthophotography collected by Surdex Corporation in 2015 and has a 6-inch ground resolution.



PANEL LOCATOR



NATIONAL FLOOD INSURANCE PROGRAM

FLOOD INSURANCE RATE MAP CALHOUN COUNTY, **FLORIDA**

PANEL 95 OF 428

Panel Contains: COMMUNITY

CALHOUN COUNTY

National Flood Insurance Program

FEMA

NUMBER PANEL SUFFIX 120403 0095

PRELIMINARY 5/8/2020

> **VERSION NUMBER** 2.4.3.5 **MAP NUMBER** 12013C0095F MAP REVISED