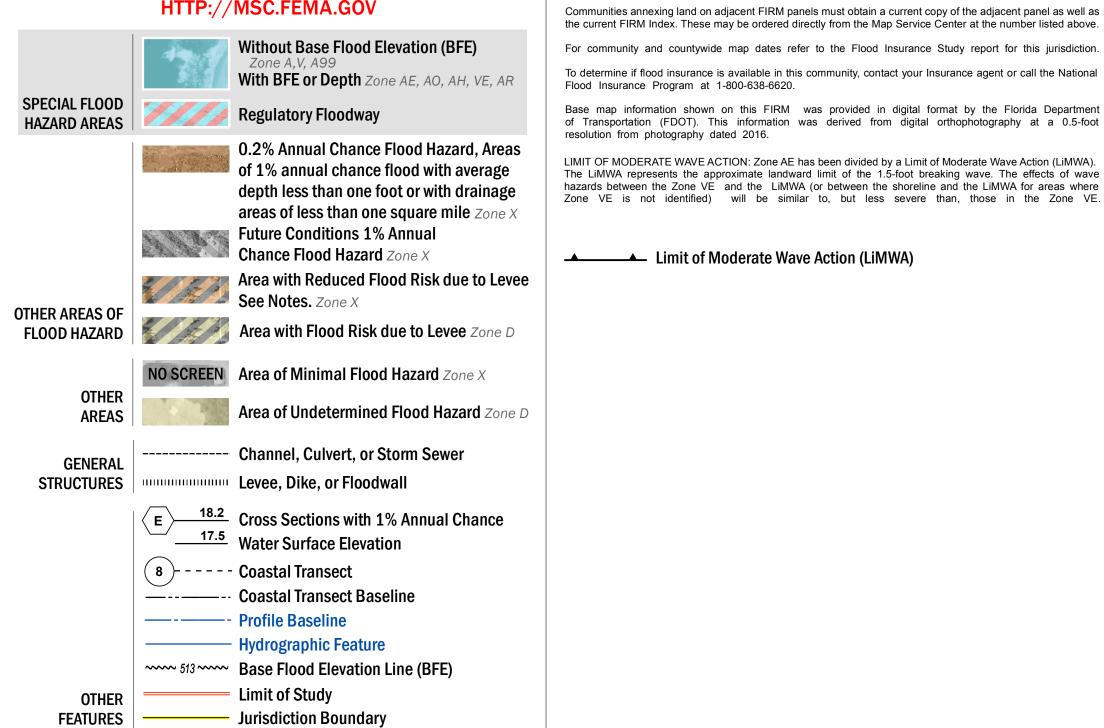


FLOOD HAZARD INFORMATION

SEE FIS REPORT FOR DETAILED LEGEND AND INDEX MAP FOR FIRM PANEL LAYOUT THE INFORMATION DEPICTED ON THIS MAP AND SUPPORTING DOCUMENTATION ARE ALSO AVAILABLE IN DIGITAL FORMAT AT HTTP://MSC.FEMA.GOV



NOTES TO USERS

For information and questions about this Flood Insurance Rate Map (FIRM), available products associated with

this FIRM, including historic versions, the current date for each FIRM panel, how to order products or the


National Flood Insurance Program (NFIP) in general, please call the FEMA Map Information eXchange at

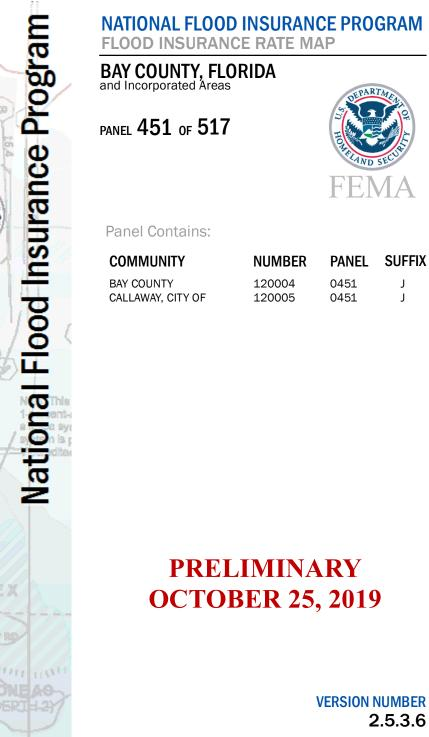
1-877-FEMA-MAP (1-877-336-2627) or visit the FEMA Map Service Center website at http://msc.fema.gov.

Available products may include previously issued Letters of Map Change, a Flood Insurance Study Report,

and/or digital versions of this map. Many of these products can be ordered or obtained directly from the website.

SCALE





MAP NUMBER 12005C0451J

MAP REVISED

J