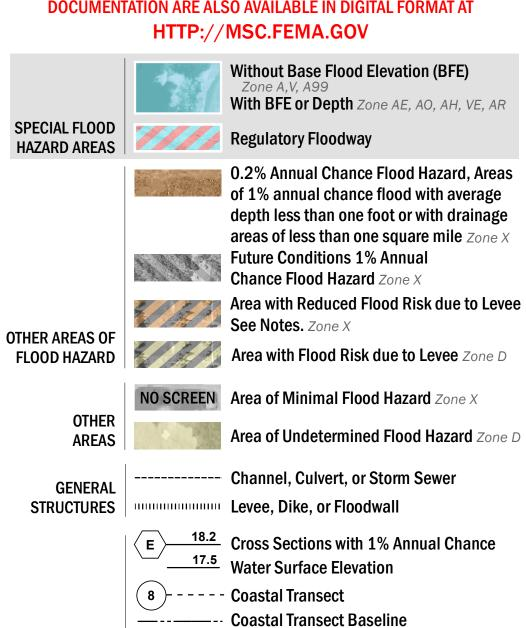


FLOOD HAZARD INFORMATION

SEE FIS REPORT FOR DETAILED LEGEND AND INDEX MAP FOR FIRM PANEL LAYOUT THE INFORMATION DEPICTED ON THIS MAP AND SUPPORTING DOCUMENTATION ARE ALSO AVAILABLE IN DIGITAL FORMAT AT



—- Profile Baseline

- Hydrographic Feature

Jurisdiction Boundary

Base Flood Elevation Line (BFE)

Limit of Study

OTHER

FEATURES

NOTES TO USERS


For information and questions about this Flood Insurance Rate Map (FIRM), available products associated with this FIRM, including historic versions, the current date for each FIRM panel, how to order products or the National Flood Insurance Program (NFIP) in general, please call the FEMA Map Information eXchange at 1-877-FEMA-MAP (1-877-336-2627) or visit the FEMA Map Service Center website at http://msc.fema.gov. Available products may include previously issued Letters of Map Change, a Flood Insurance Study Report, and/or digital versions of this map. Many of these products can be ordered or obtained directly from the website.

the current FIRM Index. These may be ordered directly from the Map Service Center at the number listed above. For community and countywide map dates refer to the Flood Insurance Study report for this jurisdiction. To determine if flood insurance is available in this community, contact your Insurance agent or call the National Flood Insurance Program at 1-800-638-6620.

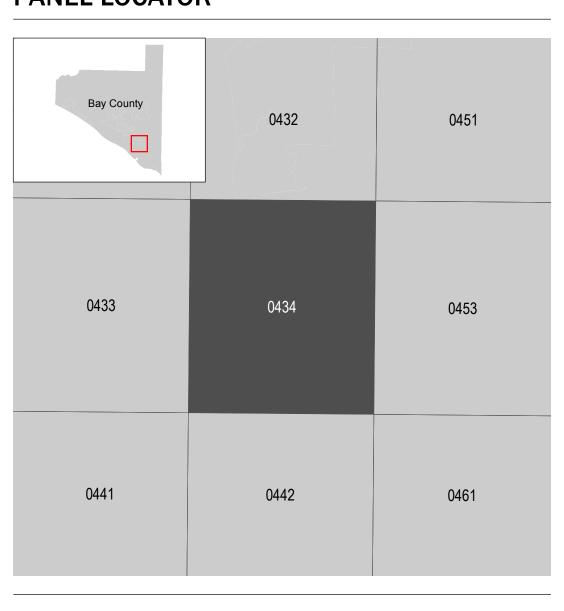
Communities annexing land on adjacent FIRM panels must obtain a current copy of the adjacent panel as well as

Base map information shown on this FIRM was provided in digital format by the Florida Department of Transportation (FDOT). This information was derived from digital orthophotography at a 0.5-foot resolution from photography dated 2016.

SCALE



PANEL LOCATOR



National Flood Insurance Program FEMA

NATIONAL FLOOD INSURANCE PROGRAM FLOOD INSURANCE RATE MAP

BAY COUNTY, FLORIDA

PANEL 434 OF 517



Panel Contains: COMMUNITY

NUMBER PANEL SUFFIX BAY COUNTY 120004 CALLAWAY, CITY OF 0434 120005

> **PRELIMINARY OCTOBER 25, 2019**

> > **VERSION NUMBER** 2.5.3.6 MAP NUMBER 12005C0434J MAP REVISED