


### FLOOD HAZARD INFORMATION

SEE FIS REPORT FOR DETAILED LEGEND AND INDEX MAP FOR FIRM PANEL LAYOUT THE INFORMATION DEPICTED ON THIS MAP AND SUPPORTING **DOCUMENTATION ARE ALSO AVAILABLE IN DIGITAL FORMAT AT** 



17.5 Water Surface Elevation

- Hydrographic Feature

**Jurisdiction Boundary** 

**Base Flood Elevation Line (BFE)** 

**Limit of Study** 

—--- Coastal Transect Baseline

—- Profile Baseline

8 ---- Coastal Transect

OTHER

**FEATURES** 

#### **NOTES TO USERS**

For information and questions about this Flood Insurance Rate Map (FIRM), available products associated with this FIRM, including historic versions, the current map date for each FIRM panel, how to order products, or the National Flood Insurance Program (NFIP) in general, please call the FEMA Mapping and Insurance eXchange at 1-877-FEMA-MAP (1-877-336-2627) or visit the FEMA Flood Map Service Center website at https://msc.fema.gov. Available products may include previously issued Letters of Map Change, a Flood Insurance Study Report, and/or digital versions of this map. Many of these products can be ordered or obtained directly from the website. directly from the website.


Communities annexing land on adjacent FIRM panels must obtain a current copy of the adjacent panel as well as the current FIRM Index. These may be ordered directly from the Flood Map Service Center at the number listed

For community and countywide map dates refer to the Flood Insurance Study Report for this jurisdiction.

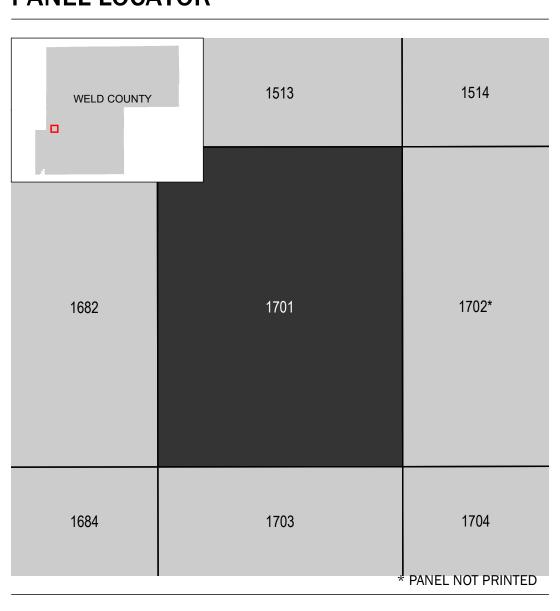
To determine if flood insurance is available in this community, contact your Insurance agent or call the National Flood Insurance Program at 1-800-638-6620.

Base map information shown on this FIRM was derived from the National Flood Hazard Layer (NFHL), dated 2016 and digital data provided by Weld County GIS Department, dated 2018 and Ortholmagery derived from the National Agriculture Imagery Program (NAIP), dated 2017.

### **SCALE**



## PANEL LOCATOR



# FEMA National Flood Insurance Program PANEL 1701 of 2250 MILLIKEN, TOWN OF

SZONEX

NATIONAL FLOOD INSURANCE PROGRAM

WELD COUNTY, COLORADO and Incorporated Areas

FLOOD INSURANCE RATE MAP



| Panel Contains:                  |                  |              |        |  |
|----------------------------------|------------------|--------------|--------|--|
| COMMUNITY                        | NUMBER           | PANEL        | SUFFIX |  |
| WELD COUNTY<br>MILLIKEN, TOWN OF | 080266<br>080187 | 1701<br>1701 | F      |  |

**PRELIMINARY** 9/17/2020

> **VERSION NUMBER** 2.6.4.6 **MAP NUMBER** 08123C1701F

> > MAP REVISED