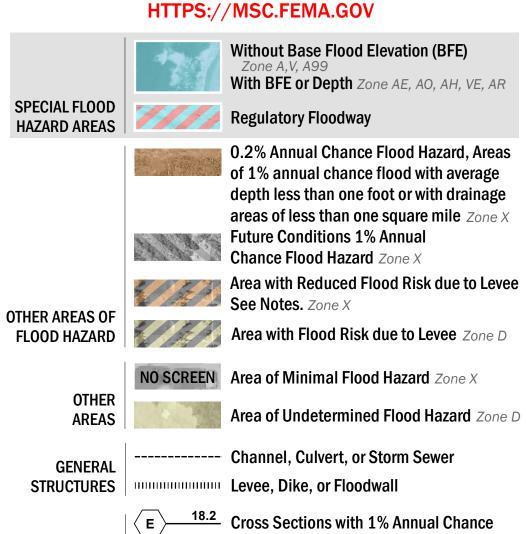


SEE FIS REPORT FOR DETAILED LEGEND AND INDEX MAP FOR FIRM PANEL LAYOUT THE INFORMATION DEPICTED ON THIS MAP AND SUPPORTING DOCUMENTATION ARE ALSO AVAILABLE IN DIGITAL FORMAT AT



Water Surface Elevation

- Hydrographic Feature

Jurisdiction Boundary

Base Flood Elevation Line (BFE)

(8)----- Coastal Transect

OTHER

FEATURES

— -- Coastal Transect Baseline

—- Profile Baseline

Limit of Study

For information and questions about this Flood Insurance Rate Map (FIRM), available products associated with this FIRM, including historic versions, the current map date for each FIRM panel, how to order products, or the National Flood Insurance Program (NFIP) in general, please call the FEMA Mapping and Insurance eXchange at 1-877-FEMA-MAP (1-877-336-2627) or visit the FEMA Flood Map Service Center website at https://msc.fema.gov. Available products may include previously issued Letters of Map Change, a Flood Insurance Study Report, and/or digital versions of this map. Many of these products can be ordered or obtained

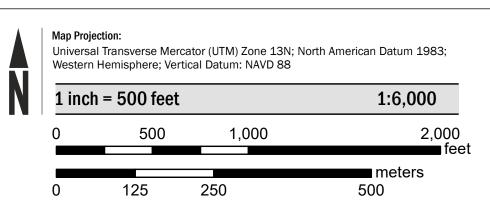
Communities annexing land on adjacent FIRM panels must obtain a current copy of the adjacent panel as well as the current FIRM Index. These may be ordered directly from the Flood Map Service Center at the number listed

directly from the website.

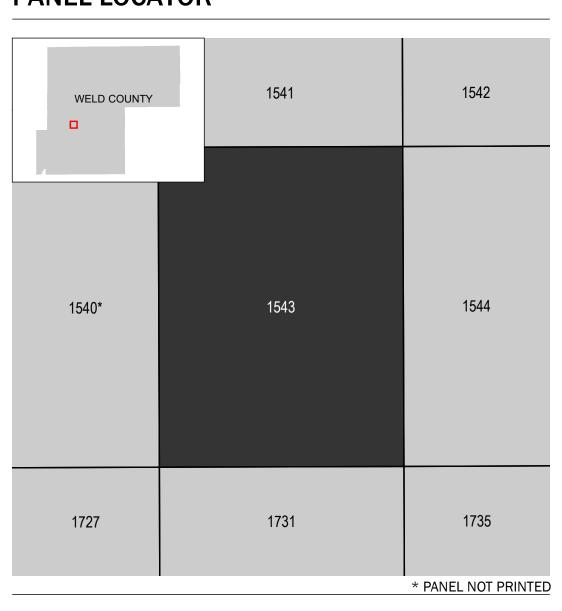
For community and countywide map dates refer to the Flood Insurance Study Report for this jurisdiction.

To determine if flood insurance is available in this community, contact your Insurance agent or call the National Flood Insurance Program at 1-800-638-6620.

Base map information shown on this FIRM was derived from the National Flood Hazard Layer (NFHL), dated 2016 and digital data provided by Weld County GIS Department, dated 2018 and Ortholmagery derived from the National Agriculture Imagery Program (NAIP), dated 2017.



PANEL LOCATOR



ational Flood Insurance Program PANEL 1543 OF 2250

NATIONAL FLOOD INSURANCE PROGRAM

FLOOD INSURANCE RATE MAP WELD COUNTY, COLORADO



Panel Contains:			
COMMUNITY	NUMBER	PANEL	SUFFIX
WELD COUNTY GARDEN CITY, TOWN OF EVANS, CITY OF GREELEY, CITY OF	080266 080246 080182 080184	1543 1543 1543 1543	F F F

PRELIMINARY 9/17/2020

> **VERSION NUMBER** 2.6.4.6 **MAP NUMBER** 08123C1543F **MAP REVISED**