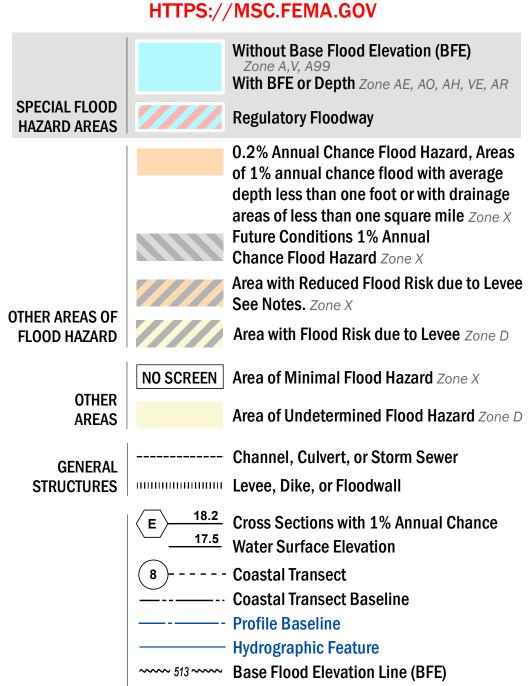


SEE FIS REPORT FOR DETAILED LEGEND AND INDEX MAP FOR FIRM PANEL LAYOUT THE INFORMATION DEPICTED ON THIS MAP AND SUPPORTING **DOCUMENTATION ARE ALSO AVAILABLE IN DIGITAL FORMAT AT**



Limit of Study

Jurisdiction Boundary

OTHER

FEATURES

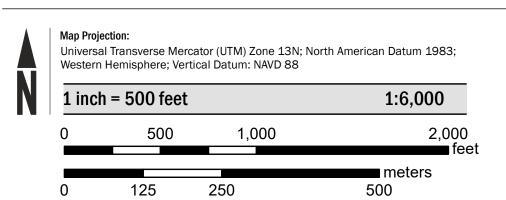
For information and questions about this Flood Insurance Rate Map (FIRM), available products associated with this FIRM, including historic versions, the current map date for each FIRM panel, how to order products, or the National Flood Insurance Program (NFIP) in general, please call the FEMA Mapping and Insurance eXchange at 1-877-FEMA-MAP (1-877-336-2627) or visit the FEMA Flood Map Service Center website at https://msc.fema.gov. Available products may include previously issued Letters of Map Change, a Flood Insurance Study Report, and/or digital versions of this map. Many of these products can be ordered or obtained directly from the website.

Communities annexing land on adjacent FIRM panels must obtain a current copy of the adjacent panel as well as the current FIRM Index. These may be ordered directly from the Flood Map Service Center at the number listed

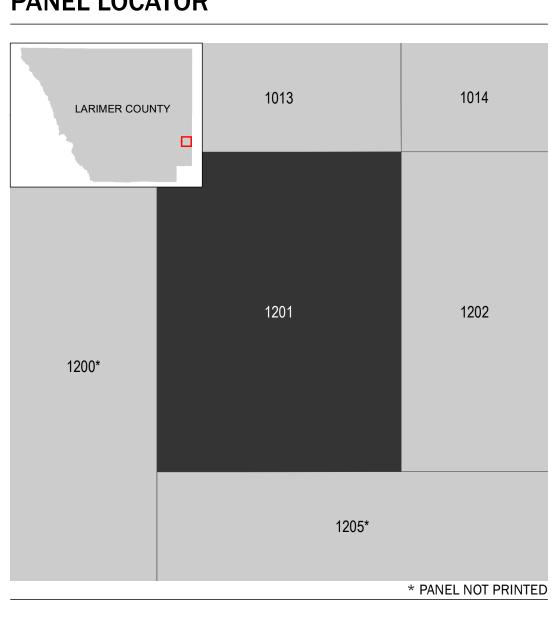
For community and countywide map dates refer to the Flood Insurance Study Report for this jurisdiction.

To determine if flood insurance is available in this community, contact your Insurance agent or call the National Flood Insurance Program at 1-800-638-6620.

Base map information shown on this FIRM was derived from the National Flood Hazard Layer (NFHL), dated 2013 and digital data provided by Larimer County GIS Department, dated 2018.



PANEL LOCATOR



NATIONAL FLOOD INSURANCE PROGRAM FLOOD INSURANCE RATE MAP

LARIMER COUNTY, COLORADO and Incorporated Areas PANEL 1201 OF 1420

Panel Contains: COMMUNITY NUMBER PANEL SUFFIX FORT COLLINS, CITY OF 080102 1201 1201 1201 LARIMER COUNTY 080101 WINDSOR, TOWN OF 080264

> **REVISED PRELIMINARY** 10/16/2023

SZONEX

VERSION NUMBER 2.6.4.6 **MAP NUMBER**

08069C1201G

MAP REVISED