

## DOCUMENTATION ARE ALSO AVAILABLE IN DIGITAL FORMAT AT HTTPS://MSC.FEMA.GOV Without Base Flood Elevation (BFE) With BFE or Depth Zone AE, AO, AH, VE, AR SPECIAL FLOOD Regulatory Floodway **HAZARD AREAS** 0.2% Annual Chance Flood Hazard. Areas of 1% annual chance flood with average depth less than one foot or with drainage areas of less than one square mile Zone X Future Conditions 1% Annual **Chance Flood Hazard** *Zone X* Area with Reduced Flood Risk due to Levee **See Notes.** Zone X OTHER AREAS OF Area with Flood Risk due to Levee Zone D FLOOD HAZARD NO SCREEN | Area of Minimal Flood Hazard Zone X OTHER **Area of Undetermined Flood Hazard** *Zone D* **AREAS** ----- Channel, Culvert, or Storm Sewer **GENERAL** STRUCTURES Levee, Dike, or Floodwall 18.2 Cross Sections with 1% Annual Chance 17.5 Water Surface Elevation (8)----- Coastal Transect —--- Coastal Transect Baseline

--------- Profile Baseline

OTHER

**FEATURES** 

Hydrographic Feature

**Jurisdiction Boundary** 

**Base Flood Elevation Line (BFE)** 

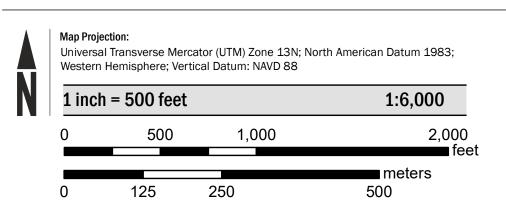
Limit of Study

For information and questions about this Flood Insurance Rate Map (FIRM), available products associated with this FIRM, including historic versions, the current map date for each FIRM panel, how to order products, or the National Flood Insurance Program (NFIP) in general, please call the FEMA Mapping and Insurance eXchange at 1-877-FEMA-MAP (1-877-336-2627) or visit the FEMA products are the products as a fine of Map Change of Flood Insurance Study Booset and Change of Flood Insurance Study Bo Available products may include previously issued Letters of Map Change, a Flood Insurance Study Report, and/or digital versions of this map. Many of these products can be ordered or obtained directly from the website.

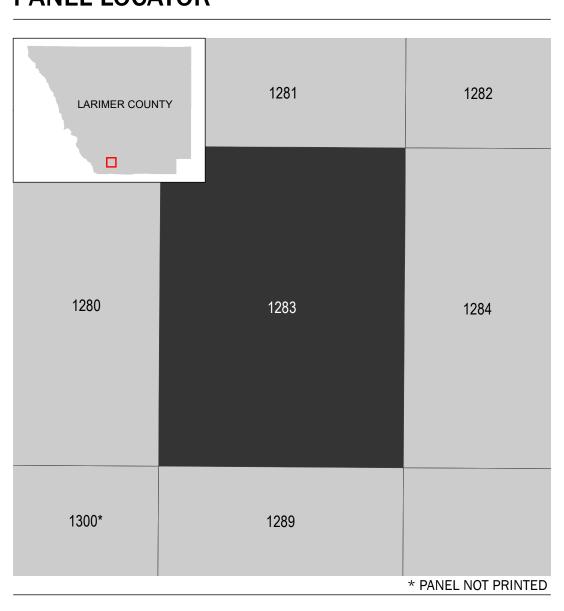
Communities annexing land on adjacent FIRM panels must obtain a current copy of the adjacent panel as well as the current FIRM Index. These may be ordered directly from the Flood Map Service Center at the number listed

For community and countywide map dates refer to the Flood Insurance Study Report for this jurisdiction. To determine if flood insurance is available in this community, contact your Insurance agent or call the National

Flood Insurance Program at 1-800-638-6620. Base map information shown on this FIRM was derived from the National Flood Hazard Layer (NFHL), dated 2013 and digital data provided by Larimer County GIS Department, dated 2018.

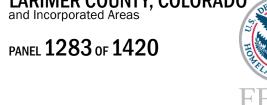


## **PANEL LOCATOR**



FLOOD INSURANCE RATE MAP

LARIMER COUNTY, COLORADO and Incorporated Areas



Panel Contains: NUMBER

COMMUNITY PANEL SUFFIX LARIMER COUNTY 080101 ESTES PARK, TOWN OF 080193 1283

**REVISED PRELIMINARY** 12/20/2021

SZONEX

**VERSION NUMBER** 2.6.4.6 **MAP NUMBER** 08069C1283G **MAP REVISED**