

DOCUMENTATION ARE ALSO AVAILABLE IN DIGITAL FORMAT AT HTTPS://MSC.FEMA.GOV Without Base Flood Elevation (BFE) With BFE or Depth Zone AE, AO, AH, VE, AR SPECIAL FLOOD Regulatory Floodway **HAZARD AREAS** 0.2% Annual Chance Flood Hazard. Areas of 1% annual chance flood with average depth less than one foot or with drainage areas of less than one square mile Zone X Future Conditions 1% Annual **Chance Flood Hazard** *Zone X* Area with Reduced Flood Risk due to Levee **See Notes.** Zone X OTHER AREAS OF Area with Flood Risk due to Levee Zone D FLOOD HAZARD NO SCREEN | Area of Minimal Flood Hazard Zone X OTHER **Area of Undetermined Flood Hazard** *Zone D* **AREAS** ----- Channel, Culvert, or Storm Sewer **GENERAL** STRUCTURES Levee, Dike, or Floodwall 18.2 Cross Sections with 1% Annual Chance 17.5 Water Surface Elevation (8) ---- Coastal Transect —--- Coastal Transect Baseline --------- Profile Baseline Hydrographic Feature **Base Flood Elevation Line (BFE)**

Limit of Study

Jurisdiction Boundary

OTHER

FEATURES

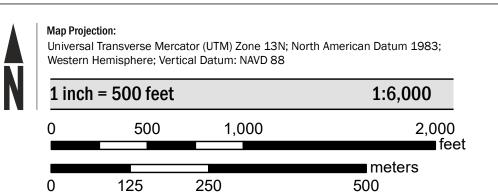
Available products may include previously issued Letters of Map Change, a Flood Insurance Study Report, and/or digital versions of this map. Many of these products can be ordered or obtained directly from the website.

Communities annexing land on adjacent FIRM panels must obtain a current copy of the adjacent panel as well as the current FIRM Index. These may be ordered directly from the Flood Map Service Center at the number listed

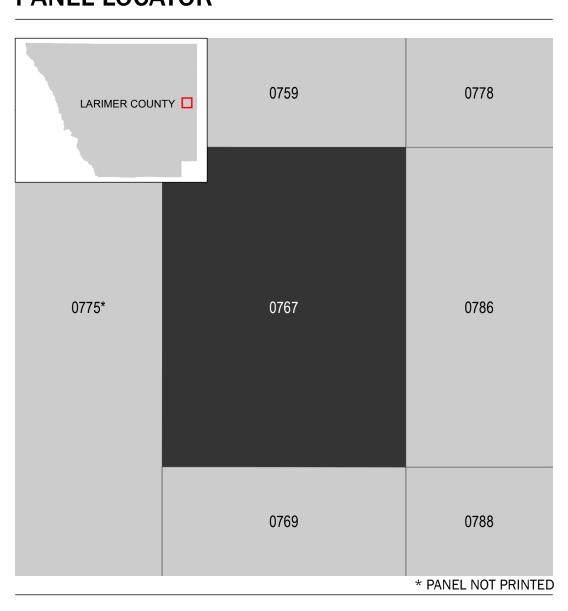
For community and countywide map dates refer to the Flood Insurance Study Report for this jurisdiction.

To determine if flood insurance is available in this community, contact your Insurance agent or call the National Flood Insurance Program at 1-800-638-6620.

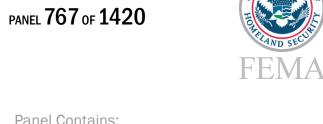
Base map information shown on this FIRM was derived from the National Flood Hazard Layer (NFHL), dated 2013 and digital data provided by Larimer County GIS Department, dated 2018.



PANEL LOCATOR



LARIMER COUNTY, COLORADO and Incorporated Areas



Panel Contains: COMMUNITY NUMBER PANEL SUFFIX WELLINGTON, TOWN OF 080104 LARIMER COUNTY 080101 0767

REVISED PRELIMINARY 12/20/2021

SZONEX

VERSION NUMBER 2.6.4.6 **MAP NUMBER** 08069C0767G **MAP REVISED**