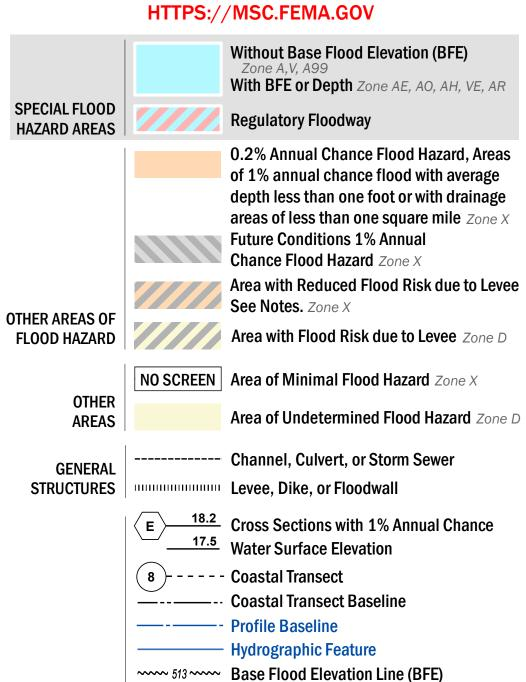


THE INFORMATION DEPICTED ON THIS MAP AND SUPPORTING DOCUMENTATION ARE ALSO AVAILABLE IN DIGITAL FORMAT AT



Limit of Study

**Jurisdiction Boundary** 

OTHER

**FEATURES** 

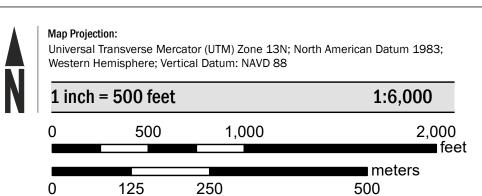
For information and questions about this Flood Insurance Rate Map (FIRM), available products associated with this FIRM, including historic versions, the current map date for each FIRM panel, how to order products, or the National Flood Insurance Program (NFIP) in general, please call the FEMA Mapping and Insurance eXchange at 1-877-FEMA-MAP (1-877-336-2627) or visit the FEMA Flood Map Service Center website at https://msc.fema.gov. Available products may include previously study to the Polymer of Map Change, a Flood Insurance Study Report, and/or digital versions of this map. Many of these products can be ordered or obtained

Communities annexing land on adjacent FIRM panels must obtain a current copy of the adjacent panel as well as the current FIRM Index. These may be ordered directly from the Flood Map Service Center at the number listed

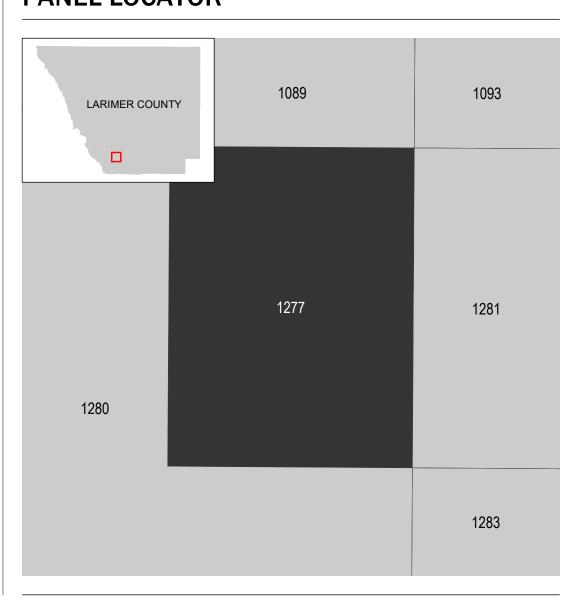
For community and countywide map dates refer to the Flood Insurance Study Report for this jurisdiction.

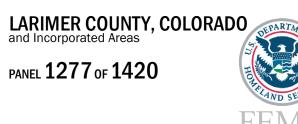
To determine if flood insurance is available in this community, contact your Insurance agent or call the National Flood Insurance Program at 1-800-638-6620.

Base map information shown on this FIRM was derived from the National Flood Hazard Layer (NFHL), dated 2013 and digital data provided by Larimer County GIS Department, dated 2018.



## **PANEL LOCATOR**





Panel Contains:

SZONEX

COMMUNITY NUMBER LARIMER COUNTY 080101

**PRELIMINARY** 1/26/2021

> **VERSION NUMBER** 2.6.4.6 **MAP NUMBER** 08069C1277G MAP REVISED

PANEL SUFFIX

1277