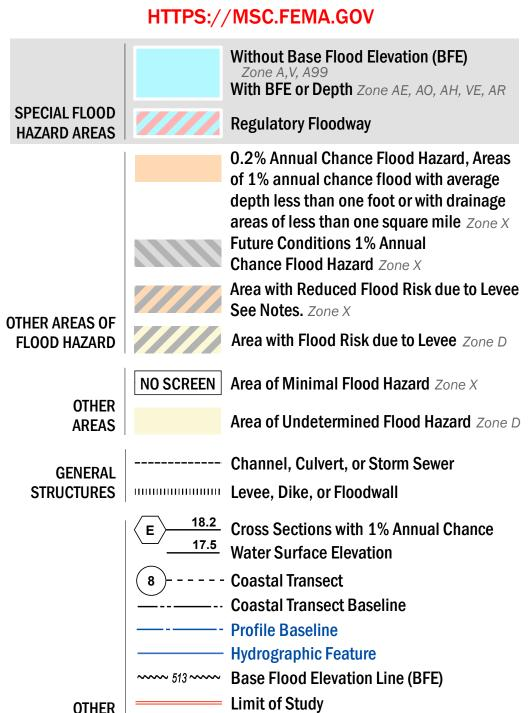


THE INFORMATION DEPICTED ON THIS MAP AND SUPPORTING DOCUMENTATION ARE ALSO AVAILABLE IN DIGITAL FORMAT AT



Jurisdiction Boundary

OTHER

FEATURES

For information and questions about this Flood Insurance Rate Map (FIRM), available products associated with this FIRM, including historic versions, the current map date for each FIRM panel, how to order products, or the National Flood Insurance Program (NFIP) in general, please call the FEMA Map Information eXchange at 1-877-FEMA-MAP (1-877-336-2627) or visit the FEMA Flood Map Service website at https://msc.fema.gov. Available products may include previously issued Letters of Map Change, a Flood Insurance Study Report, and/or digital versions of this map. Many of these products can be ordered or obtained directly from the website.

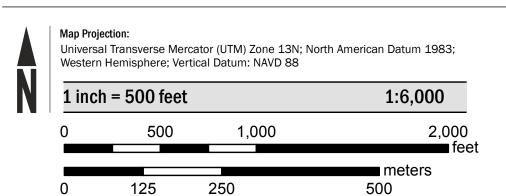
Communities annexing land on adjacent FIRM panels must obtain a current copy of the adjacent panel as well as the current FIRM Index. These may be ordered directly from the Flood Map Service Center at the number listed For community and countywide map dates refer to the Flood Insurance Study Report for this jurisdiction.

To determine if flood insurance is available in this community, contact your Insurance agent or call the National Flood Insurance Program at 1-800-638-6620.

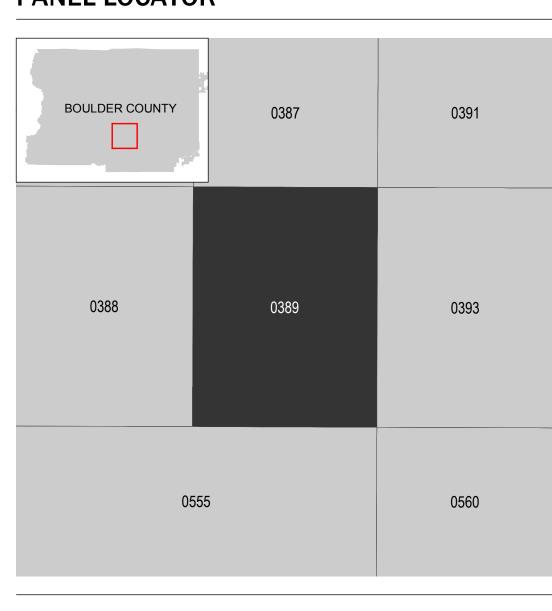
Base map information shown on this FIRM was derived from the Bureau of Land Management, dated 2011, the Boulder County GIS Department, dated 2018, and the US Department of Agriculture Natural Resources

Conservation, dated 2014.

ADMINISTRATIVE FLOODWAY: Check with your local community floodplain administrator to obtain more



PANEL LOCATOR



FLOOD INSURANCE RATE MAP BOULDER COUNTY, COLORADO and Incorporated Areas

PANEL 389 OF 615

Panel Contains: COMMUNITY

SZONEX

BOULDER COUNTY

NUMBER PANEL SUFFIX 080023

PRELIMINARY 9/30/2019

> **VERSION NUMBER** 2.5.3.6 **MAP NUMBER** 08013C0389K

> > **MAP REVISED**