

123°4'0"W

40° 46'52.52" N, 123° 1'52.55" W

## 123°4'0"W **FLOOD HAZARD INFORMATION**

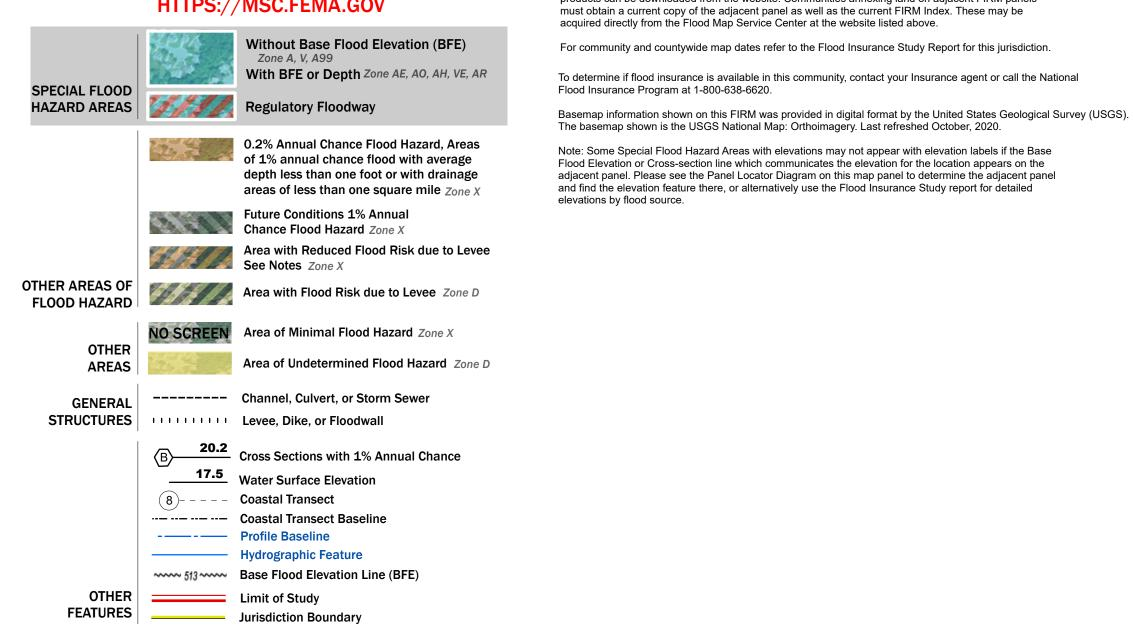
## **NOTES TO USERS**

For information and questions about this Flood Insurance Rate Map (FIRM), available effective flood hazard


Mapping and Insurance eXchange at 1-877-FEMA-MAP (1-877-336-2627) or visit the FEMA Flood Map Service Center website at https://msc.fema.gov. Available products may include previously issued Letters of Map Change, a Flood Insurance Study Report, and/or digital versions of this map. Many of these products can be downloaded from the website. Communities annexing land on adjacent FIRM panels

information for your community, or the National Flood Insurance Program (NFIP) in general, please call the FEMA

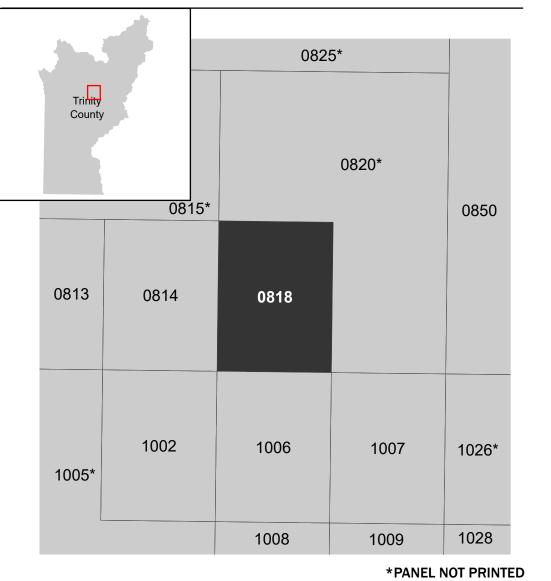
SEE FIS REPORT FOR DETAILED LEGEND AND INDEX MAP FOR FIRM PANEL LAYOUT THE INFORMATION DEPICTED ON THIS MAP AND SUPPORTING DOCUMENTATION ARE ALSO AVAILABLE IN DIGITAL FORMAT AT HTTPS://MSC.FEMA.GOV



## SCALE



## PANEL LOCATOR



123°2'0"W NATIONAL FLOOD INSURANCE PROGRAM National Flood Insurance Program FLOOD INSURANCE RATE MAP TRINITY COUNTY CALIFORNIA AND INCORPORATED AREAS **Panel Contains:** COMMUNITY TRINITY COUNTY UNINCORPORATED AREAS

**FEMA** 

MAP NUMBER 06105C0818G EFFECTIVE DATE Prelim Issue Date: 09/27/2024

NUMBER PANEL SUFFIX 060401 0818 G