

122° 35' 37.5"

6395000 FT

**FENIA** 

## FLOOD HAZARD INFORMATION

## SEE FIS REPORT FOR DETAILED LEGEND AND INDEX MAP FOR FIRM PANEL LAYOUT THE INFORMATION DEPICTED ON THIS MAP AND SUPPORTING DOCUMENTATION ARE ALSO AVAILABLE IN DIGITAL FORMAT AT HTTPS://MSC.FEMA.GOV

			Many of these products car
	71	Without Base Flood Elevation (BFE) Zone A,V, A99 With BFE or Depth Zone AE, AO, AH, VE, AR	Communities annexing land the current FIRM Index. Th above. For community and county
SPECIAL FLOOD HAZARD AREAS		Regulatory Floodway	To determine if flood insurar Flood Insurance Program
		0.2% Annual Chance Flood Hazard, Areas of 1% annual chance flood with average depth less than one foot or with drainage areas of less than one square mile Zone X Future Conditions 1% Annual Chance Flood Hazard Zone X Area with Reduced Flood Risk due to Levee	Base map information show Agriculture (USDA). This ir photography dated 2018.
OTHER AREAS OF FLOOD HAZARD		See Notes. <i>Zone X</i> Area with Flood Risk due to Levee <i>Zone D</i>	
OTHER AREAS	NO SCREEN	Areas of Minimal Flood Hazard <i>Zone X</i> Area of Undetermined Flood Hazard <i>Zone D</i>	
GENERAL STRUCTURES		Channel, Culvert, or Storm Sewer Levee, Dike, or Floodwall	
	E 18.2 17.5 8	Cross Sections with 1% Annual Chance Water Surface Elevation Coastal Transect Coastal Transect Baseline Profile Baseline Hydrographic Feature Base Flood Elevation Line (BFE)	
OTHER FEATURES	<u> </u>	Limit of Study Jurisdiction Boundary	

## NOTES TO USERS

For information and questions about this Flood Insurance Rate Map (FIRM), available products associated For information and questions about this Flood Insurance Rate Map (FIRM), available products associated with this FIRM, including historic versions, the current map date for each FIRM panel, how to order products, or the National Flood Insurance Program (NFIP) in general, please call the FEMA Mapping and Insurance eXchange at 1-877-FEMA-MAP (1-877-336-2627) or visit the FEMA Flood Map Service Center website at https://msc.fema.gov. Available products may include previously issued Letters of Map Change, a Flood Insurance Study Report, and/or digital versions of this map. Many of these products can be ordered or obtained directly from the website.


nd on adjacent FIRM panels must obtain a current copy of the adjacent panel as well as These may be ordered directly from the Flood Map Service Center at the number listed

ntywide map dates refer to the Flood Insurance Study Report for this jurisdiction.

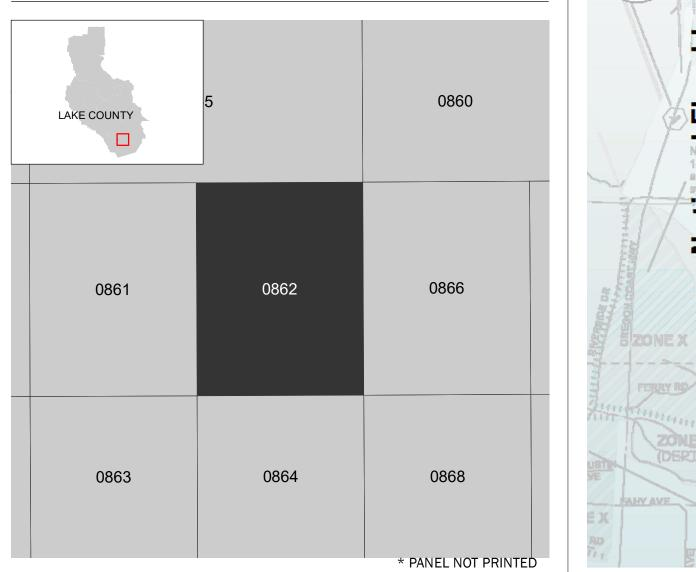
rrance is available in this community, contact your Insurance agent or call the National am at 1-800-638-6620.


own on this FIRM was provided in digital format by the United States Department of information was derived from digital orthophotography at a 2-foot resolution from

## SCALE









**VERSION NUMBER** 2.6.4.6

Е

MAP NUMBER 06033C0862E

MAP REVISED