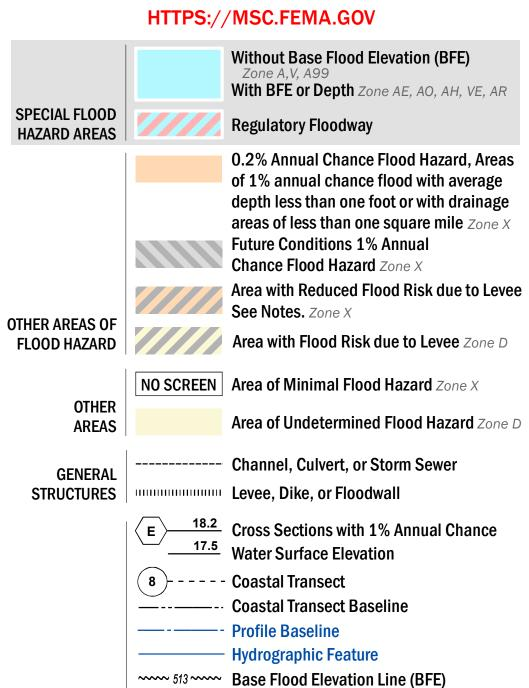


THE INFORMATION DEPICTED ON THIS MAP AND SUPPORTING **DOCUMENTATION ARE ALSO AVAILABLE IN DIGITAL FORMAT AT** 



**Limit of Study** 

**Jurisdiction Boundary** 

OTHER

**FEATURES** 

National Flood Insurance Program (NFIP) in general, please call the FEMA Map Information eXchange at 1-877-FEMA-MAP (1-877-336-2627) or visit the FEMA Flood Map Service Center website at https://msc.fema.gov. Available products may include previously issued Letters of Map Change, a Flood Insurance Study Report, and/or digital versions of this map. Many of these products can be ordered or obtained directly from the website.

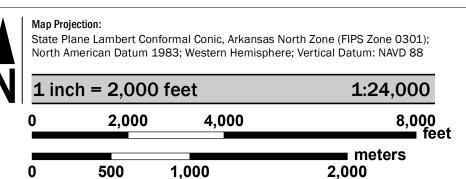
Communities annexing land on adjacent FIRM panels must obtain a current copy of the adjacent panel as well as the current FIRM Index. These may be ordered directly from the Flood Map Service Center at the number listed

For community and countywide map dates refer to the Flood Insurance Study Report for this jurisdiction. To determine if flood insurance is available in this community, contact your Insurance agent or call the National

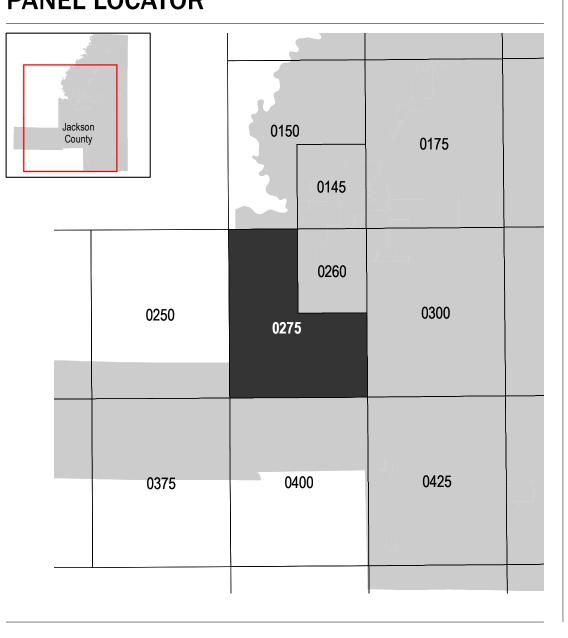
Flood Insurance Program at 1-800-638-6620. Base map information shown on this FIRM was derived from digital data obtained from the Arkansas GIS Office: road files dated 2019, municipal boundaries dated 2020, county boundaries dated 2014, and public land survey system (PLSS) grids dated 2014. The 7.5 minute series quadrangle topographic maps were provided by the

United States Geological Survey (USGS) dated 2019. The water bodies and stream lines were also provided by

USGS and dated 2020.



## **PANEL LOCATOR**



JACKSON COUNTY, **ARKANSAS** 

PANEL 275 OF 525

JACKSON COUNTY

**Panel Contains:** COMMUNITY

NUMBER PANEL SUFFIX

050096 0275

**REVISED PRELIMINARY** 1/11/2023

> **VERSION NUMBER** 2.6.3.6 MAP NUMBER 05067C0275F **MAP REVISED**