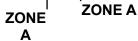


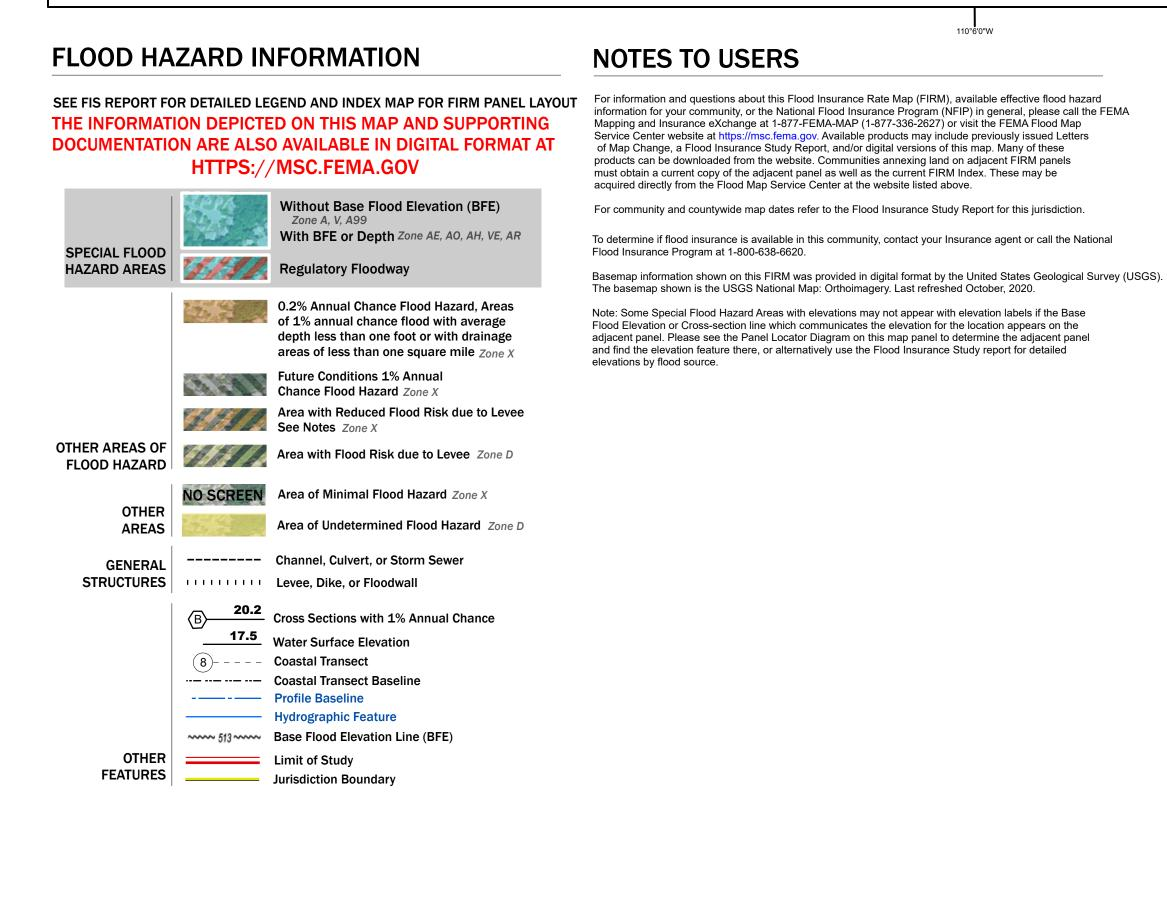
110°4'0"W

110°6'0"V

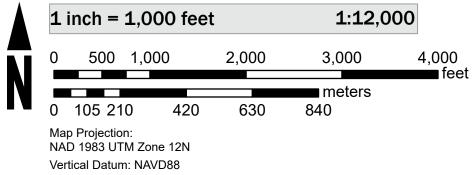
31° 26'15.02" N, 110° 3'45.04" W

ZONE A

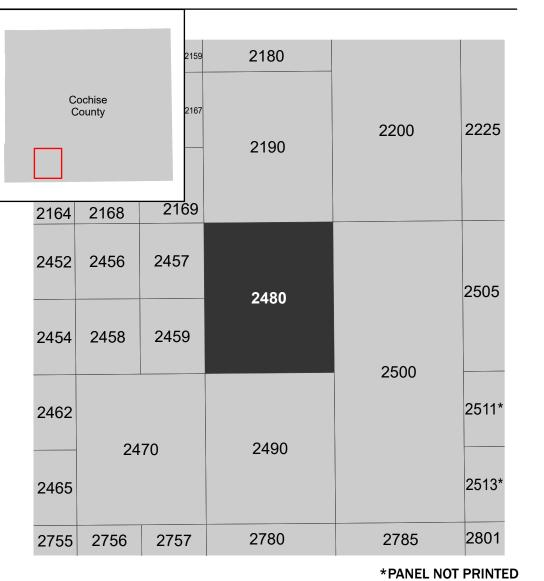




SCALE



PANEL LOCATOR



110°4'0"W NATIONAL FLOOD INSURANCE PROGRAM National Flood Insurance Program **FEMA** FLOOD INSURANCE RATE MAP **COCHISE COUNTY** ARIZONA AND INCORPORATED AREAS **Panel Contains:** COMMUNITY COCHISE COUNTY UNINCORPORATED AREAS

NUMBER PANEL SUFFIX 040012 2480 н

MAP NUMBER 04003C2480H EFFECTIVE DATE Prelim Issue Date: 10/11/2024