

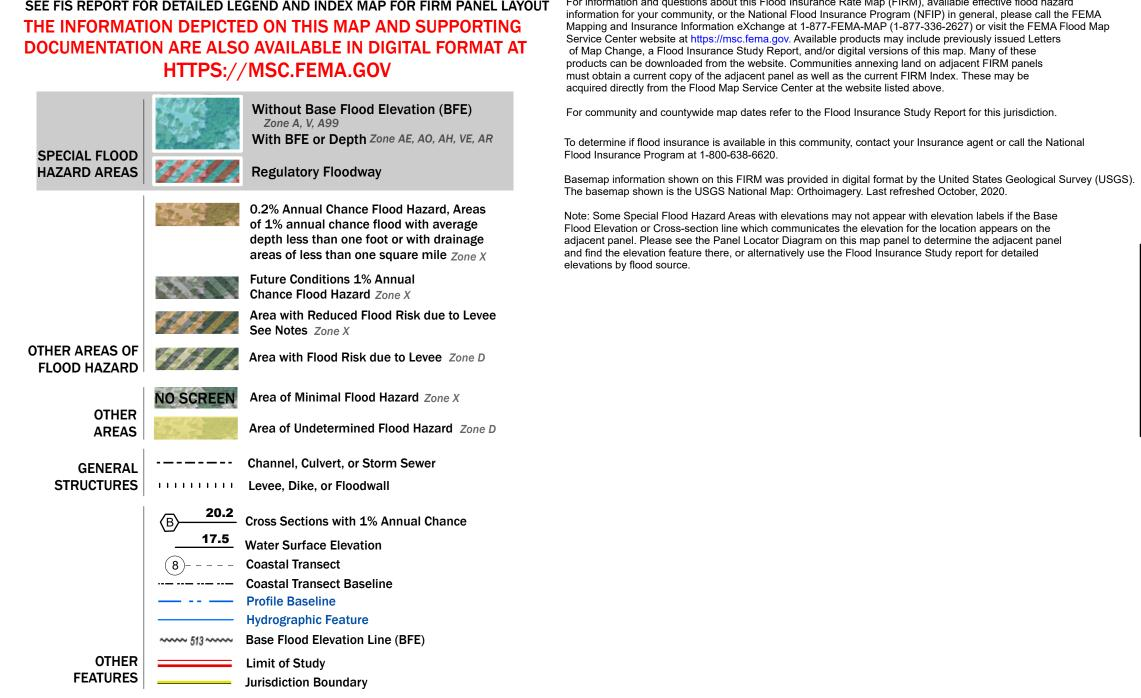
86°42'0"W

FLOOD HAZARD INFORMATION


NOTES TO USERS

For information and questions about this Flood Insurance Rate Map (FIRM), available effective flood hazard

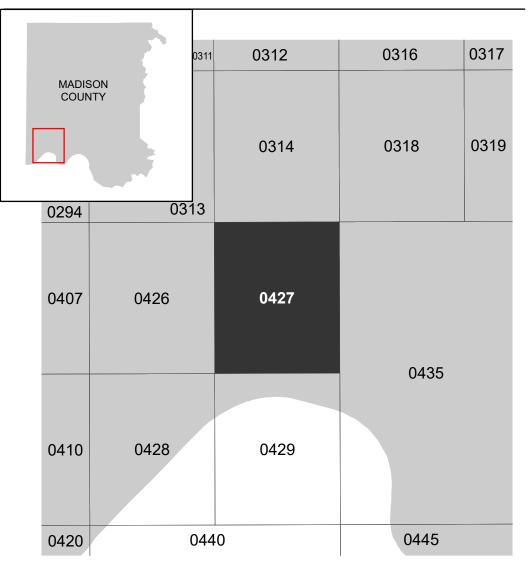
SEE FIS REPORT FOR DETAILED LEGEND AND INDEX MAP FOR FIRM PANEL LAYOUT THE INFORMATION DEPICTED ON THIS MAP AND SUPPORTING DOCUMENTATION ARE ALSO AVAILABLE IN DIGITAL FORMAT AT HTTPS://MSC.FEMA.GOV



86°42'0"W SCALE



PANEL LOCATOR



NATIONAL FLOOD INSURANCE PROGRAM National Flood Insurance Program FLOOD INSURANCE RATE MAP MADISON COUNTY ALABAMA AND INCORPORATED

Panel Contains:

AREAS

S FEMA

COMMUNITY NUMBER PANEL SUFFIX MADISON COUNTY UNINCORPORATED 010151 0427 H AREAS CITY OF 010153 0427 H HUNTSVILLE

> MAP NUMBER 01089C0427H EFFECTIVE DATE Prelim Issue Date: 02/09/2023