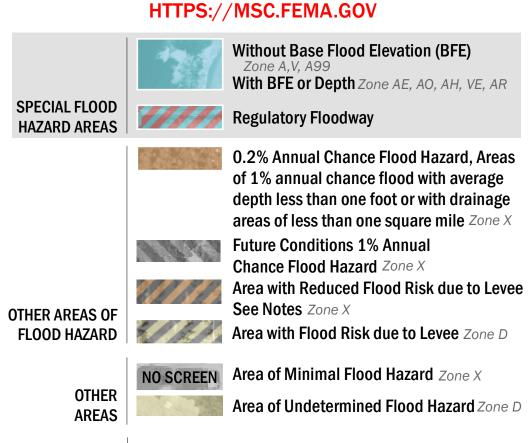


### FLOOD HAZARD INFORMATION

SEE FIS REPORT FOR DETAILED LEGEND AND INDEX MAP FOR FIRM PANEL LAYOUT THE INFORMATION DEPICTED ON THIS MAP AND SUPPORTING **DOCUMENTATION ARE ALSO AVAILABLE IN DIGITAL FORMAT AT** 



---- Channel, Culvert, or Storm Sewer **GENERAL** STRUCTURES Levee, Dike, or Floodwall 18.2 Cross Sections with 1% Annual Chance
17.5 Water Surface Elevation (BFE) 8 ----- Coastal Transect — -- Coastal Transect Baseline **Profile Baseline Hydrographic Feature Base Flood Elevation Line (BFE)** 

Limit of Study

**Jurisdiction Boundary** 

OTHER

**FEATURES** 

#### **NOTES TO USERS**


For information and questions about this Flood Insurance Rate Map (FIRM), available products associated with For information and questions about this Flood Insurance Rate Map (FIRM), available products associated with this FIRM, including historic versions, the current map date for each FIRM panel, how to order products, or the National Flood Insurance Program (NFIP) in general, please call the FEMA Mapping and Insurance eXchange at 1-877-FEMA-MAP (1-877-336-2627) or visit the FEMA Flood Map Service Center website at https://msc.fema.gov. Available products may include previously issued Letters of Map Change, a Flood Insurance Study Report, and/or digital versions of this map. Many of these products can be ordered or obtained directly from the website.

Communities annexing land on adjacent FIRM panels must obtain a current copy of the adjacent panel as well as the current FIRM Index. These may be ordered directly from the Map Service Center at the number listed above. For community and countywide map dates refer to the Flood Insurance Study report for this jurisdiction.

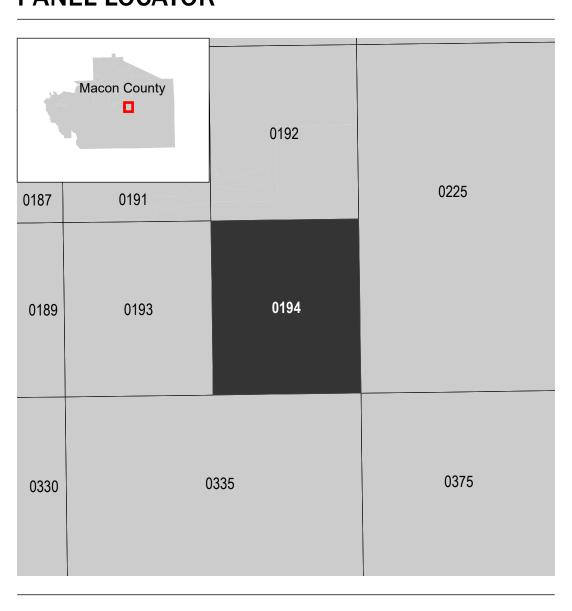
To determine if flood insurance is available in this community, contact your insurance agent or call the National Flood Insurance Program at 1-800-638-6620.

Base map information shown on this FIRM was derived from multiple sources. This information was photogrammetrically compiled at a scale of 1"=200' from aerial photography dated 2016.

### **SCALE**



# PANEL LOCATOR



## NATIONAL FLOOD INSURANCE PROGRAM FLOOD INSURANCE RATE MAP

MACON COUNTY, ALABAMA

and Incorporated Areas

PANEL 194 of 525 **Panel Contains:** 

COMMUNITY

National Flood Insurance Program

FEMA

MACON COUNTY

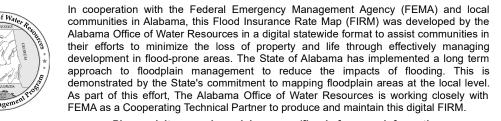
NUMBER 010148

PANEL SUFFIX

0194

**PRELIMINARY** 2/2/2022

> VERSION NUMBER 2.6.4.5 **MAP NUMBER** 01087C0194E **MAP REVISED**



Please visit www.adeca.alabama.gov/floods for more information.