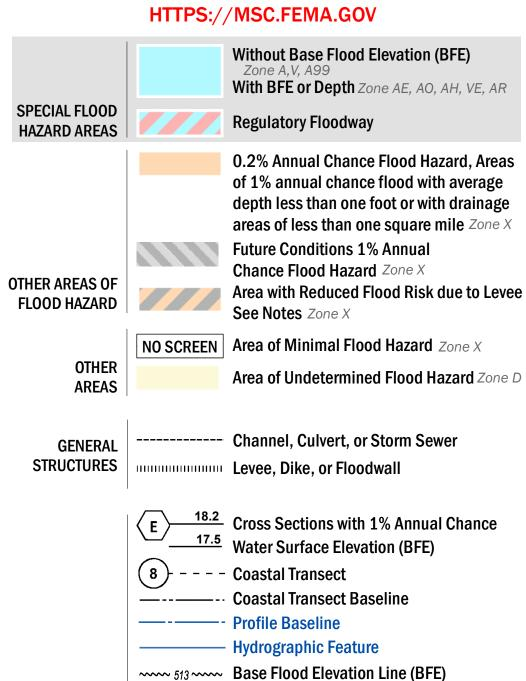


**DOCUMENTATION ARE ALSO AVAILABLE IN DIGITAL FORMAT AT** 



**Limit of Study** 

**Jurisdiction Boundary** 

OTHER

**FEATURES** 

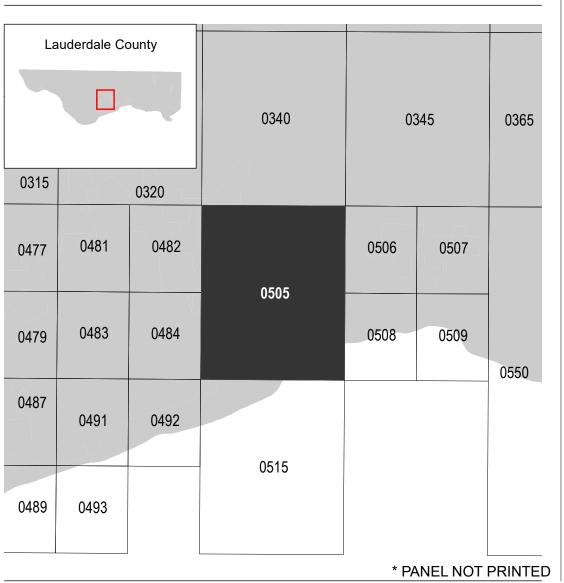
products, or the National Flood Insurance Program in general, please call the FEMA Mapping and Insurance eXchange at 1-877-FEMA-MAP (1-877-336-2627) or visit the FEMA Map Service Center website at https://msc.fema.gov. Available products may include previously issued Letters of Map Change, a Flood Insurance Study Report, and/or digital versions of this map. Many of these products can be ordered or obtained directly from

Communities annexing land on adjacent FIRM panels must obtain a current copy of the adjacent panel as well as the current FIRM Index. These may be ordered directly from the Map Service Center at the number listed above.

To determine if flood insurance is available in this community, contact your insurance agent or call the National Flood Insurance Program at 1-800-638-6620.

For community and countywide map dates refer to the Flood Insurance Study report for this jurisdiction.

## Base map information shown on this FIRM was derived from multiple sources, including the U.S. Bureau of the Census, U.S. Geological Survey and FEMA's Map Service Center. PANEL LOCATOR



1:12,000

Meters

1,000

4,000

and Incorporated Areas PANEL 505 OF 626



anel	Contains:	
MMUNITY		
ORFN	CF. CITY OF	

National

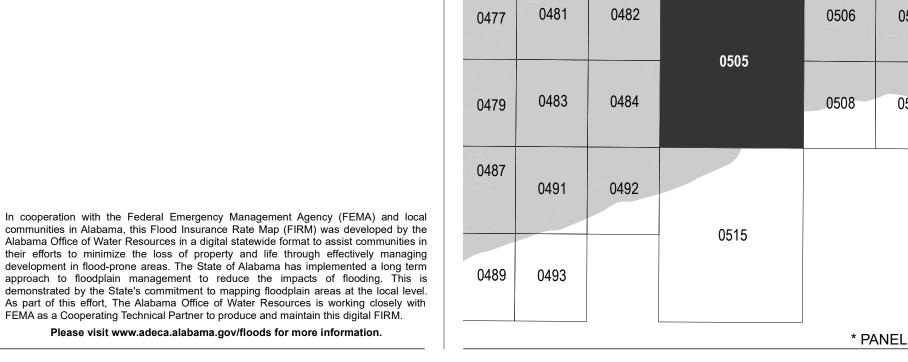
NUMBER 010140 LAUDERDALE COUNTY 010323 SAINT FLORIAN, TOWN OF 010505

**PANEL** 0505 0505 0505

**PRELIMINARY** 

2/04/2021

2.6.4.5 **MAP NUMBER** 01077C0505E **MAP REVISED** 



1 inch = 1,000 feet

250

1,000

2,000

500