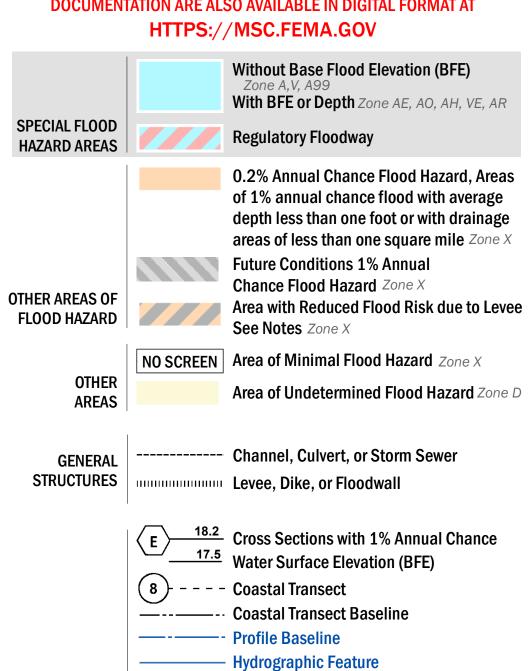


DOCUMENTATION ARE ALSO AVAILABLE IN DIGITAL FORMAT AT



----- 513 ---- Base Flood Elevation Line (BFE)

Jurisdiction Boundary

Limit of Study

OTHER

FEATURES

products, or the National Flood Insurance Program in general, please call the FEMA Mapping and Insurance eXchange at 1-877-FEMA-MAP (1-877-336-2627) or visit the FEMA Map Service Center website at https://msc.fema.gov. Available products may include previously issued Letters of Map Change, a Flood Insurance Study Report, and/or digital versions of this map. Many of these products can be ordered or obtained directly from

Communities annexing land on adjacent FIRM panels must obtain a current copy of the adjacent panel as well as the current FIRM Index. These may be ordered directly from the Map Service Center at the number listed above.

For community and countywide map dates refer to the Flood Insurance Study report for this jurisdiction. To determine if flood insurance is available in this community, contact your insurance agent or call the National

Flood Insurance Program at 1-800-638-6620. Base map information shown on this FIRM was derived from multiple sources, including the U.S. Bureau of the Census, U.S. Geological Survey and FEMA's Map Service Center.

In cooperation with the Federal Emergency Management Agency (FEMA) and local

communities in Alabama, this Flood Insurance Rate Map (FIRM) was developed by the


Alabama Office of Water Resources in a digital statewide format to assist communities in

their efforts to minimize the loss of property and life through effectively managing development in flood-prone areas. The State of Alabama has implemented a long term

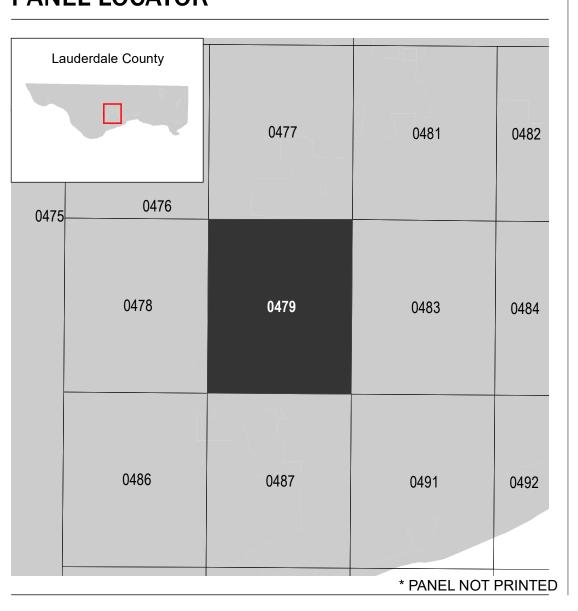
approach to floodplain management to reduce the impacts of flooding. This is demonstrated by the State's commitment to mapping floodplain areas at the local level. As part of this effort, The Alabama Office of Water Resources is working closely with

Please visit www.adeca.alabama.gov/floods for more information.

FEMA as a Cooperating Technical Partner to produce and maintain this digital FIRM.



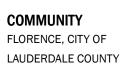
PANEL LOCATOR



and Incorporated Areas PANEL 479 OF 626

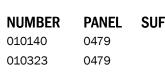


Panel Contains:









PRELIMINARY 2/04/2021

> VERSION NUMBER 2.6.4.5 **MAP NUMBER**

01077C0479E **MAP REVISED**