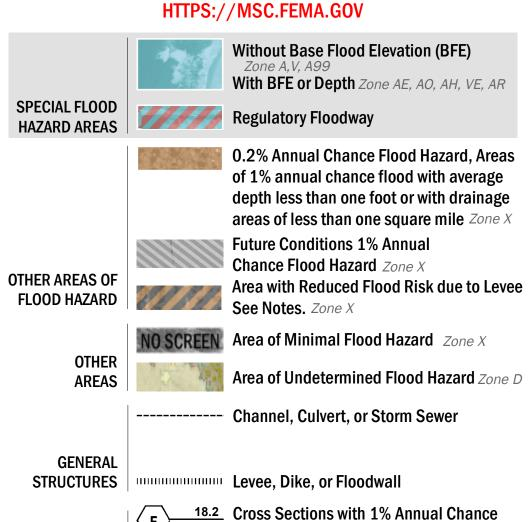


## FLOOD HAZARD INFORMATION

SEE FIS REPORT FOR DETAILED LEGEND AND INDEX MAP FOR FIRM PANEL LAYOUT THE INFORMATION DEPICTED ON THIS MAP AND SUPPORTING DOCUMENTATION ARE ALSO AVAILABLE IN DIGITAL FORMAT AT



17.5 Water Surface Elevation

**Hydrographic Feature** 

**Jurisdiction Boundary** 

**Base Flood Elevation Line (BFE)** 

Limit of Study

- - - Coastal Transect

OTHER

**FEATURES** 

————— Coastal Transect Baseline

## **NOTES TO USERS**

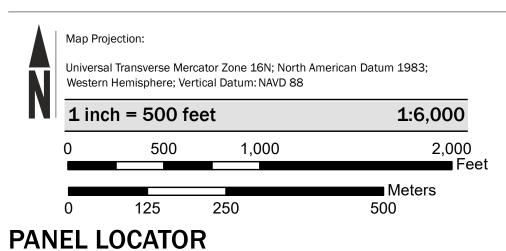
For information and questions about this Flood Insurance Rate Map (FIRM), available products associated with this FIRM, including historic versions, the current map date for each FIRM panel, how to order products, or the National Flood Insurance Program (NFIP) in general, please call the FEMA Map Information eXchange at 1-877-FEMA-MAP (1-877-336-2627) or visit the FEMA Flood Map Service Center website at https://msc.fema.gov. Available products may include previously issued Letters of Map Change, a Flood Insurance Study Report, and/or digital versions of this map. Many of these products can be ordered or obtained directly from the website.

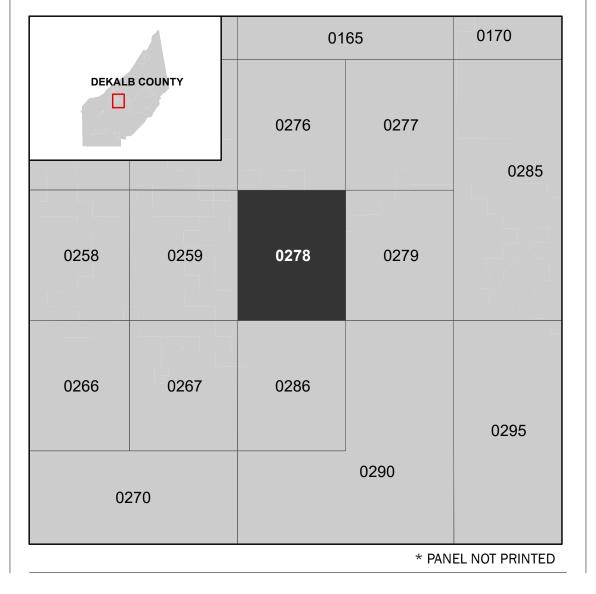
Communities annexing land on adjacent FIRM panels must obtain a current copy of the adjacent panel as well as the current FIRM Index. These may be ordered directly from the Flood Map Service Center at the number listed

For community and countywide map dates refer to the Flood Insurance Study Report for this jurisdiction. To determine if flood insurance is available in this community, contact your Insurance agent or call the National Flood Insurance Program at 1-800-638-6620.

Base map information shown on this FIRM was provided in digital format by the DeKalb County Revenue Commission. This information was photogrammetrically compiled at a scale of 1" = 100', 1" = 200', or 1" = 400' from aerial photography dated 2011.

## **SCALE**





## NATIONAL FLOOD INSURANCE PROGRAM FLOOD INSURANCE RATE MAP

**DEKALB COUNTY, ALABAMA** and Incorporated Areas PANEL 278 OF 506



FEMA

National Flood Insurance Program

anel Contains:			
OMMUNITY	NUMBER	PANEL	SUFFIX
EKALB COUNTY	010320	0278	F
AINSVILLE, CITY OF	010368	0278	F
HILOH, TOWN OF	010399	0278	F

**PRELIMINARY** 9/7/2020

> **VERSION NUMBER** 2.4.3.5 **MAP NUMBER** 01049C0278F

> > **MAP REVISED**

