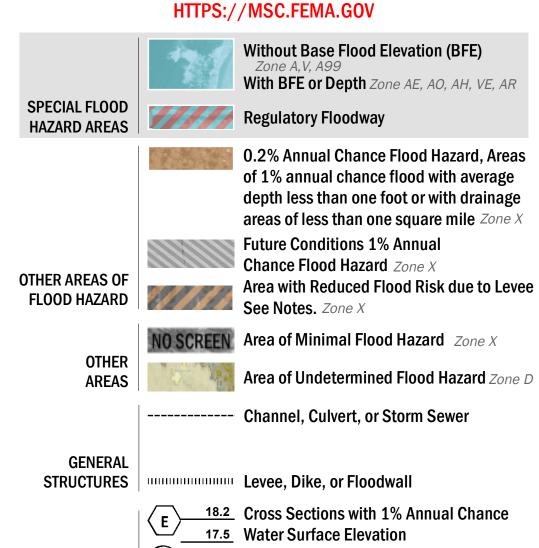


## FLOOD HAZARD INFORMATION

SEE FIS REPORT FOR DETAILED LEGEND AND INDEX MAP FOR FIRM PANEL LAYOUT THE INFORMATION DEPICTED ON THIS MAP AND SUPPORTING DOCUMENTATION ARE ALSO AVAILABLE IN DIGITAL FORMAT AT



- - - Coastal Transect

OTHER

**FEATURES** 

————— Coastal Transect Baseline

**Hydrographic Feature** 

**Jurisdiction Boundary** 

**Base Flood Elevation Line (BFE)** 

Limit of Study

**NOTES TO USERS** 

For information and questions about this Flood Insurance Rate Map (FIRM), available products associated

with this FIRM, including historic versions, the current map date for each FIRM panel, how to order

products, or the National Flood Insurance Program (NFIP) in general, please call the

FEMA Map Information eXchange at 1-877-FEMA-MAP (1-877-336-2627) or visit the FEMA Flood

Map Service Center website at https://msc.fema.gov. Available products may include previously

issued Letters of Map Change, a Flood Insurance Study Report, and/or digital versions of this map.

Communities annexing land on adjacent FIRM panels must obtain a current copy of the adjacent panel as well as the current FIRM Index. These may be ordered directly from the Flood Map Service Center at the number listed

For community and countywide map dates refer to the Flood Insurance Study Report for this jurisdiction.

To determine if flood insurance is available in this community, contact your Insurance agent or call the National Flood Insurance Program at 1-800-638-6620.

Base map information shown on this FIRM was provided in digital format by the DeKalb County Revenue

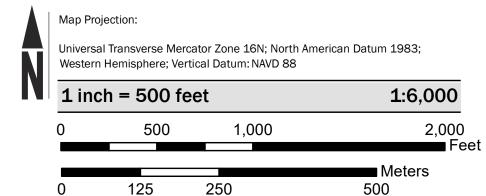
Commission. This information was photogrammetrically compiled at a scale of 1" = 100', 1" = 200', or 1" = 400' from aerial photography dated 2011.

Many of these products can be ordered or obtained directly from the website.

In cooperation with the Federal Emergency Management Agency (FEMA) and local communities in Alabama, this Flood Insurance Rate Map (FIRM) was developed by the Alabama Office of Water Resources in a digital statewide format to assist communities in their efforts to minimize the loss of property and life through effectively managing development in flood-prone areas. The State of Alabama has implemented a long term approach to floodplain management to reduce the impacts of flooding. This is demonstrated by the State's commitment to mapping floodplain areas at the local level. As part of this effort, The Alabama Office of Water Resources is working closely with FEMA as a Cooperating Technical Partner to produce and maintain this digital FIRM.

Please visit www.adeca.alabama.gov/floods for more information.

## **SCALE**

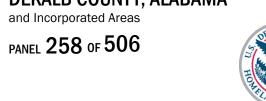


## PANEL LOCATOR

A	0145		0165
DEKALB COUNTY  0255	0256	0257	0276
	0258	0259	0278
0265	0266	0267	0286
0263	0270		0290
* PANEL NOT PRINTED			

NATIONAL FLOOD INSURANCE PROGRAM

FLOOD INSURANCE RATE MAP **DEKALB COUNTY, ALABAMA** 



**Panel Contains:** 

ational Flood Insurance Program

COMMUNITY NUMBER **DEKALB COUNTY** 010320 FYFFE, TOWN OF

PANEL SUFFIX 010355 0258

**PRELIMINARY** 9/7/2020

> **VERSION NUMBER** 2.4.3.5 **MAP NUMBER** 01049C0258F

> > **MAP REVISED**