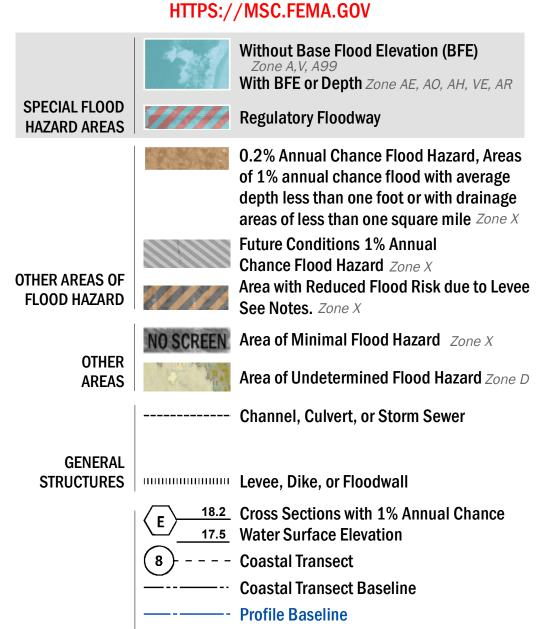


SEE FIS REPORT FOR DETAILED LEGEND AND INDEX MAP FOR FIRM PANEL LAYOUT THE INFORMATION DEPICTED ON THIS MAP AND SUPPORTING DOCUMENTATION ARE ALSO AVAILABLE IN DIGITAL FORMAT AT



Hydrographic Feature

Jurisdiction Boundary

Base Flood Elevation Line (BFE)

Limit of Study

OTHER

FEATURES

For information and questions about this Flood Insurance Rate Map (FIRM), available products associated with this FIRM, including historic versions, the current map date for each FIRM panel, how to order products, or the National Flood Insurance Program (NFIP) in general, please call the FEMA Map Information eXchange at 1-877-FEMA-MAP (1-877-336-2627) or visit the FEMA Flood Map Service Center website at https://msc.fema.gov. Available products may include previously issued Letters of Map Change, a Flood Insurance Study Report, and/or digital versions of this map. Many of these products can be ordered or obtained directly from the website.

Communities annexing land on adjacent FIRM panels must obtain a current copy of the adjacent panel as well as the current FIRM Index. These may be ordered directly from the Flood Map Service Center at the number listed

For community and countywide map dates refer to the Flood Insurance Study Report for this jurisdiction. To determine if flood insurance is available in this community, contact your Insurance agent or call the National Flood Insurance Program at 1-800-638-6620.

Base map information shown on this FIRM was provided in digital format by the DeKalb County Revenue Commission. This information was photogrammetrically compiled at a scale of 1" = 100', 1" = 200', or 1" = 400' from aerial photography dated 2011.

In cooperation with the Federal Emergency Management Agency (FEMA) and local communities in Alabama, this Flood Insurance Rate Map (FIRM) was developed by the

Alabama Office of Water Resources in a digital statewide format to assist communities in their efforts to minimize the loss of property and life through effectively managing

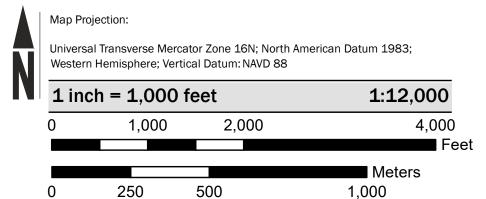
development in flood-prone areas. The State of Alabama has implemented a long term approach to floodplain management to reduce the impacts of flooding. This is

demonstrated by the State's commitment to mapping floodplain areas at the local level.

As part of this effort, The Alabama Office of Water Resources is working closely with


Please visit www.adeca.alabama.gov/floods for more information.

FEMA as a Cooperating Technical Partner to produce and maintain this digital FIRM.



PANEL LOCATOR

DEKALB COUNTY		0158	0159	0180		
0162		0166	0167	0190		
0165		0170		0188	0189	
0276	0277	0285		0301	0302	
0278	0279		0284	0303	0304	
* PANEL NOT PRINTED						



NATIONAL FLOOD INSURANCE PROGRAM

DEKALB COUNTY, ALABAMA

FLOOD INSURANCE RATE MAP

and Incorporated Areas PANEL 170 of 506



Panel Contains:							
COMMUNIT	Υ						

NUMBER PANEL SUFFIX DEKALB COUNTY 010320 0170 RAINSVILLE, CITY OF 010368 SYLVANIA, TOWN OF 010364 0170

> **PRELIMINARY** 9/7/2020

VERSION NUMBER 2.4.3.5 **MAP NUMBER** 01049C0170F **MAP REVISED**